ROBERT LAGA Chairman

NICHOLAS FANNIN Vice Chairman

RICHARD FRANZETTI, P.E. *Wetland Inspector*

ROSE TROMBETTA Secretary

TOWN OF CARMEL ENVIRONMENTAL CONSERVATION BOARD



60 McAlpin Avenue Mahopac, New York 10541 Tel. (845) 628-1500 - Ext. 190 www.ci.carmel.ny.us

BOARD MEMBERS

Edward Barnett Anthony Federice Nicole Sedran

ENVIRONMENTAL CONSERVATION BOARD AGENDA

APRIL 20, 2023 - 7:30 P.M.

ELIGIBLE FOR A PERMIT

<u>APPLICANT</u>	ADDRESS	TAX MAP #	COMMENTS
1. NYCDEP West Branch Auxiliary Dam	34 Drewville Road	651-5	Site Plan (Planning Board Referral)
2. Bullet Hole Farms, Inc.	360 Bullet Hole Road	53.17-1-39	Tree Harvesting

SUBMISSION OF AN APPLICATION OR LETTER OF PERMISSION

3. Margolis, Anne	9 Averill Drive	64.12-2-19	Replace and Add On to
			Deck

MISCELLANEOUS

4. Minutes - 02/16/23 & 03/02/23

Anne Margolis and Shannon Ramsaywak 9 Averill Drive Mahopac, NY 10541

03/24/2023

Robert Laga, Chairman of the Environmental Conservation Board & Board Members Town of Carmel 60 McAlpin Avenue Mahopac, NY 10541

Re: Construction sequence for 9 Averill Drive, Mahopac, NY 10541 Tax Map # 64.12-2-19

We are requesting a Wetland Permit to replace and add on to the existing deck. The following is the project plan:

-Install silt fence
-Dig out under the existing deck with mini excavator
-Dig out footings by hand and install the sonotube
-Pour and mix concrete by hand
-Pour seventeen (17) piers
-Remove the form and back fill with existing clean fill
-Install 2" gravel under the deck
-New decking material will be wood
-Dumpster for debris will be parked on driveway, in front of the house
-No heavy equipment to be used, except the mini excavator
-700 square feet will be disturbed
-All materials will be held outside of wetland buffer area
-Grass seed and hay will be provided near completion of work

Sincerely,

Anne Margolis & Shannon Ramsaywak

ROBERT LAGA Chairman

NICHOLAS FANNIN Vice Chairman

RICHARD FRANZETTI Wetland Inspector

ROSE TROMBETTA Secretary TOWN OF CARMEL ENVIRONMENTAL CONSERVATION BOARD

BOARD MEMBERS

Edward Barnett Anthony Federice Nicole Sedran

60 McAlpin Avenue Mahopac, New York 10541 Tel. (845) 628-1500 - Ext. 190 www.ci.carmel.ny.us

APPLICATION FOR WETLAND PERMIT OR LETTER OF PERMISSION

Address of Applicant: PAVERILL DRIVE MAHDPAC NY LUSY/ Email: MARGULIS. ANNE @ GMAIL.	
	A.
Telephone# 914 980 1286 Name and Address of Owner if different from Applicant:	HIL LEVY
Property Address: <u>9</u> AVERILL DRIVE Tax Map # <u>U9,12.2019</u> Agency Submitting Application if Applicable: <u>NA</u> Location of Wetland: <u>LAKE INHARCE</u> Size of Work Section & Specific Location: <u>7600 SQ FT</u> Will Project Utilize State Owned Lands? If Yes, Specify: <u>NO</u>	Î
Type and extent of work (feet of new channel, yards of material to be removed, draining, dredging, filling, etc). A brief description of the regulated activity (attach supporting details). LEMINE REPLACE AND ON TO DECK	ng,
SEC ATTACITED	

Proposed Start Date: MAY 2023 Anticipated Completion Date: MINE 2023 Fee Paid \$ 225.00 Pd

CERTIFICATION

I hereby affirm under penalty of perjury that information provided on this form is true to the best of my knowledge and belief, false statements made herein are punishable as a Class A misdemeanor pursuant to Section 210.45 of the Penal Law. As a condition to the issuance of a permit, the applicant accepts full legal responsibility for all damage, direct or indirect, or whatever nature, and by whomever suffered, arising out of the project described here-in and agrees to indemnify and save harmless the Town of Carmel from suits, actions, damages and costs of every name and description resulting from the said project.

SIGNATURE

Short Environmental Assessment Form Part 1 - Project Information

.

 \mathbf{i}

.*

١.

.

11

٠.

Instructions for Completing

Part 1 – Project Information. The applicant or project sponsor is responsible for the completion of Part 1. Responses become part of the application for approval or funding, are subject to public review, and may be subject to further verification. Complete Part 1 based on information currently available. If additional research or investigation would be needed to fully respond to any item, please answer as thoroughly as possible based on current information.

Complete all items in Part 1. You may also provide any additional information which you believe will be needed by or useful to the lead agency; attach additional pages as necessary to supplement any item.

Part 1 – Project and Sponsor Information		
Name of Action or Project:		
NEW DECK		
Project Location (describe, and attach a location map):		
9 AVERILI DEIVE MAARPHE NY 16541 Brief Description of Proposed Action:		
Brief Description of Proposed Action:		1.5.6.1.1.1.1.1.1.1.1.1.1.1.1.1.1.1.1.1.
RENIVE REFLECE AND TOD ON TO		
THE TRUE TO TO TO	DECK	
Name of Applicant or Sponsor:	Telephone: 9:11. CC	20 . 2
ATVINE WHAT IN IS	Telephone: 914 98	
Addressi	E-Mail: MAR. GCLIS.	ANNE S MIHIL. 2
Address: 9 AVERILL DR		
City/PO:	Q	
q MATTOPAC	State:	Zip Code: 10541
1. Does the proposed action only involve the legislative adoption of a plan, loca	l law, ordinance,	NO YES
administrative rule, or regulation?		
If Yes, attach a narrative description of the intent of the proposed action and the e may be affected in the municipality and proceed to Part 2. If no, continue to quest	nvironmental resources th tion 2.	at D K
2. Does the proposed action require a permit, approval or funding from any other		NO YES
If Yes, list agency(s) name and permit or approval:	с <u> </u>	
3. a. Total acreage of the site of the proposed action?	47.	
b. Total acreage to be physically disturbed?	$\frac{7}{\sqrt{FT}}$ acres	
c. Total acreage (project site and any contiguous properties) owned		
or controlled by the applicant or project sponsor? 700	<u>SQFT</u> acres	
4. Check all land uses that occur on, are adjoining or near the proposed action:		
5. Urban Rural (non-agriculture) Industrial Commercia	Residential (subur	han)
Forest Agriculture Aquatic Other(Spec	,	cuity
Parkland	,11y).	

5. Is the proposed action,	NO YE	S N/A
a. A permitted use under the zoning regulations?		
b. Consistent with the adopted comprehensive plan?		
6. Is the proposed action consistent with the predominant character of the existing built or natural landscape?	NO	YES
7. Is the site of the proposed action located in, or does it adjoin, a state listed Critical Environmental Area?	NO	YES
If Yes, identify:		
8. a. Will the proposed action result in a substantial increase in traffic above present levels?	NO	YES
b. Are public transportation services available at or near the site of the proposed action?		
c. Are any pedestrian accommodations or bicycle routes available on or near the site of the proposed action?	X	
9. Does the proposed action meet or exceed the state energy code requirements?	NO	YES
If the proposed action will exceed requirements, describe design features and technologies:		
10. Will the proposed action connect to an existing public/private water supply?	NO	YES
If No, describe method for providing potable water:		
11. Will the proposed action connect to existing wastewater utilities?	NO	YES
If No, describe method for providing wastewater treatment:		
12. a. Does the project site contain, or is it substantially contiguous to, a building, archaeological site, or district which is listed on the National or State Basister of View of Paris	NO	YES
which is listed on the National or State Register of Historic Places, or that has been determined by the Commissioner of the NYS Office of Parks, Recreation and Historic Preservation to be eligible for listing on the State Register of Historic Places?	V	
b. Is the project site, or any portion of it, located in or adjacent to an area designated as sensitive for archaeological sites on the NY State Historic Preservation Office (SHPO) archaeological site inventory?		
13. a. Does any portion of the site of the proposed action, or lands adjoining the proposed action, contain wetlands or other waterbodies regulated by a federal, state or local agency?	NO	YES
b. Would the proposed action physically alter, or encroach into, any existing wetland or waterbody?		
If Yes, identify the wetland or waterbody and extent of alterations in square feet or acres:		
	-	
	-	

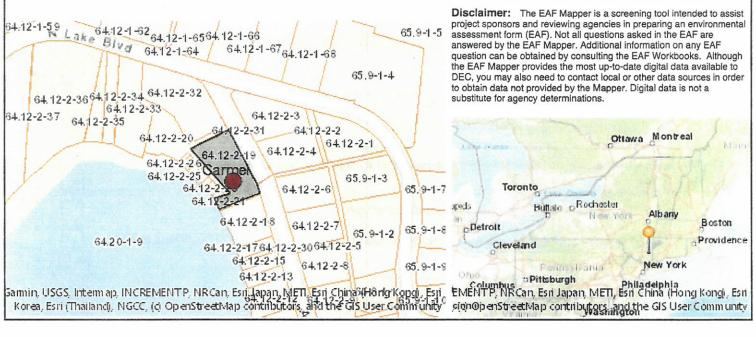
1

14. Identify the typical habitat types that occur on, or are likely to be found on the project site. Check all that apply		
Shoreline Forest Agricultural/grasslands Early mid-successional	:	
Wetland Urban Suburban		
15. Does the site of the proposed action contain any species of animal, or associated habitats, listed by the State or Federal government as threatened or endangered?	NO	YES
Northern Long-eared Bat		
16. Is the project site located in the 100-year flood plan?		V
so the project site located in the 100-year flood plan?	NO	YES
	V	
17. Will the proposed action exacts of		
17. Will the proposed action create storm water discharge, either from point or non-point sources? If Yes,	NO	YES
	K	
a. Will storm water discharges flow to adjacent properties?	Ń	
b. Will storm water discharges be directed to established conveyance systems (runoff and storm drains)? If Yes, briefly describe:	R.	
If Yes, briefly describe:	\square	
	100	
18 Does the proposed action includ		
18. Does the proposed action include construction or other activities that would result in the impoundment of water or other liquids (e.g., retention pond, waste lagoon, dam)?	NO	YES
If Yes, explain the purpose and size of the impoundment:	4	
	TA	
	E	
19. Has the site of the proposed action or an adjoining property been the location of an active or closed solid waste management facility?	NO	YES
If Yes, describe:	NO	IES
	T	
	X	
20. Has the site of the proposed action or an adjoining property been the subject of remediation (ongoing or completed) for hazardous waste?		
completed) for hazardous waste? If Yes, describe:	NO	YES
11 Tos, describe.		
	V	
I CERTIFY THAT THE INFORMATION PROVIDED		
I CERTIFY THAT THE INFORMATION PROVIDED ABOVE IS TRUE AND ACCURATE TO THE BE MY KNOWLEDGE	ST OF	
Applicant/manage/		
Applicant/sponsor/name: ANNE MARGOLIS Date: 4/10/2	-3	
Signature: Title:		
1100		

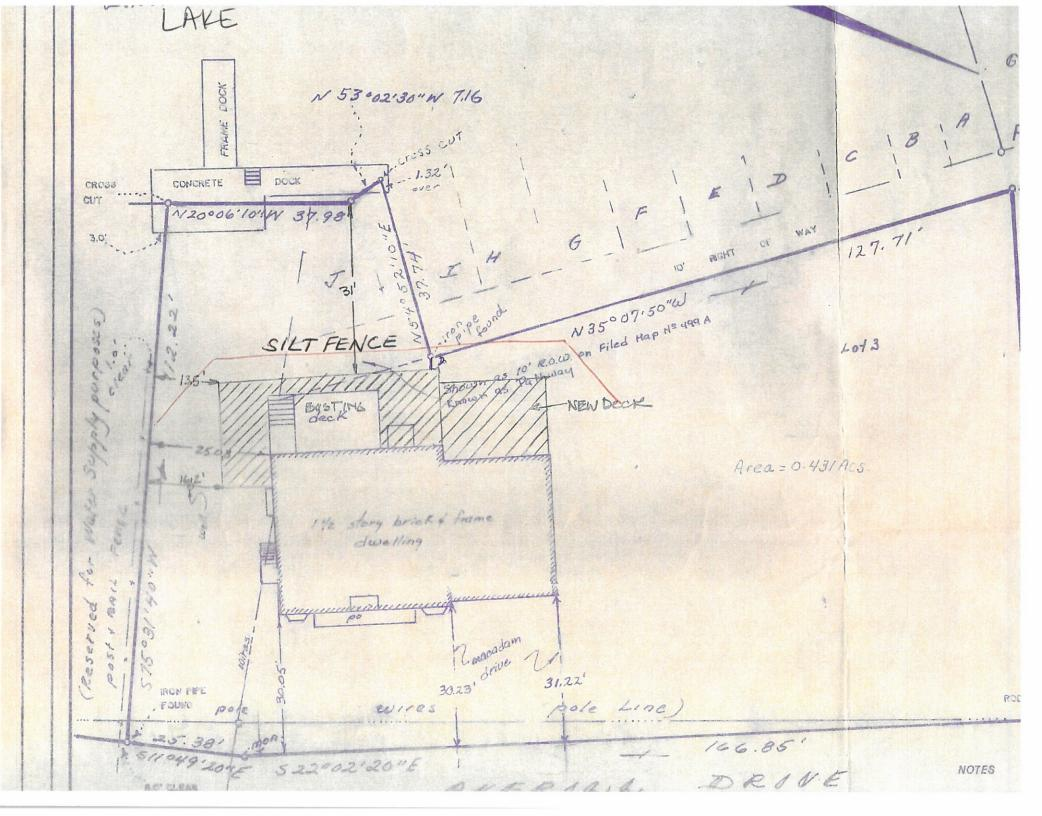
. .

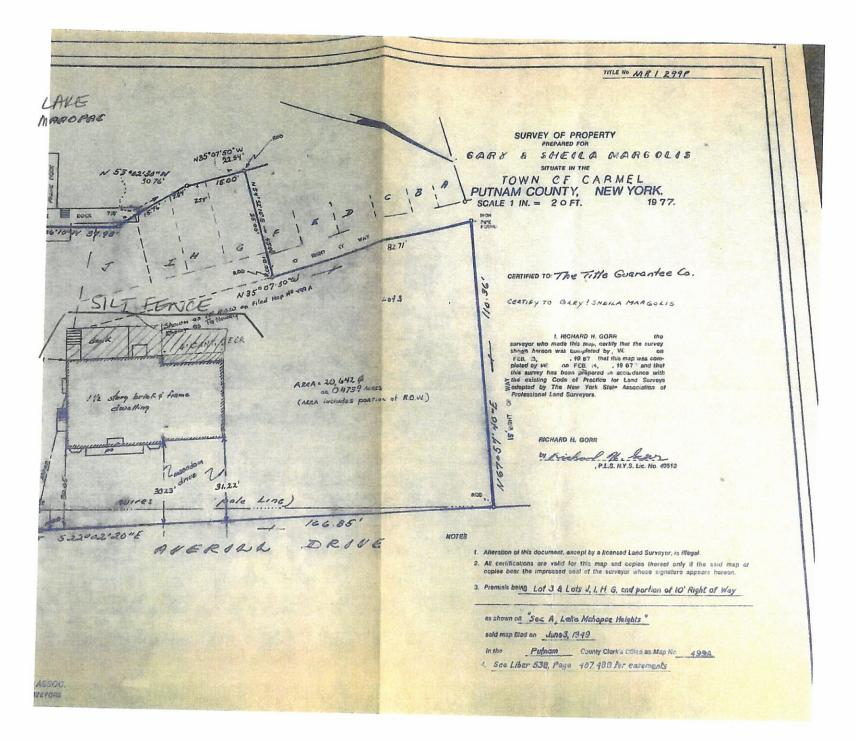
•

EAF Mapper Summary Report



Part 1 / Question 7 [Critical Environmental Area]	No	
Part 1 / Question 12a [National or State Register of Historic Places or State Eligible Sites]	No	
Part 1 / Question 12b [Archeological Sites]	Yes	
Part 1 / Question 13a [Wetlands or Other Regulated Waterbodies]	Yes - Digital mapping information on local and federal wetlands and waterbodies is known to be incomplete. Refer to EAF Workbook.	
Part 1 / Question 15 [Threatened or Endangered Animal]	Yes	
Part 1 / Question 15 [Threatened or Endangered Animal - Name]	Northern Long-eared Bat	
Part 1 / Question 16 [100 Year Flood Plain]	No	
Part 1 / Question 20 [Remediation Site]	No	





From: Margolis Annie animarg3@yahoo.com Subject: Please print Date: Today at 10:26 AM Yo: Exprop exprop@comcast.net

