ROBERT LAGA Chairman

NICHOLAS FANNIN Vice Chairman

RICHARD FRANZETTI, P.E. *Wetland Inspector*

ROSE TROMBETTA Secretary

TOWN OF CARMEL ENVIRONMENTAL CONSERVATION BOARD



60 McAlpin Avenue Mahopac, New York 10541 Tel. (845) 628-1500 - Ext. 190 www.ci.carmel.ny.us

BOARD MEMBERS

Edward Barnett Anthony Federice Nicole Sedran

ENVIRONMENTAL CONSERVATION BOARD AGENDA

MAY 5, 2022 - 7:30 P.M.

ELIGIBLE FOR A PERMIT

APPLICANT	ADDRESS	TAX MAP #	COMMENTS
1. Girolamo, Mark & Denise	276 West Lake Blvd	64.16-1-26	Construct 2 Car Garage And Breezeway
2. Hansen, John	28 Silver Gate Road	86.12-1-1	Construct Single Family Home & Septic System

SUBMISSION OF AN APPLICATION OR LETTER OF PERMISSION

3.	Cioffi, Frank	436 Austin Road	64.5-1-48	Construct Building In
				Buffer

MISCELLANEOUS

4. Minutes -04/21/22

Frank A. Cioffi 436 Austin Rd. Mahopac, NY 10541

April 26, 2022

Robert Laga, Chairman Environmental Conservation Board and Members

Town of Carmel 60 McAlpin Ave. Mahopac, NY 1541

Regarding application for Wetlands permit for 436 Austin Rd, Tax map # 64.5-1-48

I am planning to construct a small building on my property that is in the wetlands buffer zone. I will be removing two trees on the south side of the structure that would block sunlight to the greenhouse portion of the building. Also removing one tree on the north side that will be too close to the foundation.

A silt fence will be installed between the excavated area and the stream to the east of the work zone. Excavation and foundation/masonry work will begin followed by wood frame construction. All work zone debris will be contained and cleaned up as required. Thank you for your consideration.

Frank A. Cioffi

E.		
ROBERT LAGA Chairman NICHOLAS FANNIN Vice Chairman RICHARD FRANZETTI Wetland Inspector ROSE TROMBETTA Secretary	TOWN OF CARMEL INVIRONMENTAL CONSERVATION BOARD 60 McAlpin Avenue Mahopac, New York 10541 Tel. (845) 628-1500 - Ext. 190 www.cl.carmel.ny.us	BOARD MEMBERS Edward Barnett Anthony Federice Nicole Sedran
APPLICATION F	OR WETLAND PERMIT OR LETTER OI	F PERMISSION
Name of Applicant:FR	ANK A. CIOFFI	
Address of Applicant: 430	AUSTIN RO EMAIL: MURECONS	S@ OPTONLINE. NET
Telephone# 914 490 68	2/Name and Address of Owner if different fr	om Applicant:
Agency Submitting Applica Location of Wetland: STR Size of Work Section & Spe	LUSTIN R.) MAHOPAC 10541 Tax Map # (tion if Applicable: EAM AT REAR (EAST) SIDE OF HOUSE cific Location: REAR OF HOUSE 30' × (wned Lands? If Yes, Specify: NO	
dredging, filling, etc). A details).	(feet of new channel, yards of material to be brief description of the regulated activity (at BUILDING ON CEMENT BLOCK Found	tach supporting
	6' TO HOUSE GREENHOUSE, REMAINING 22'XI	
Proposed Start Date: JULY	2422 Anticipated Completion Date: OCT 2022 CERTIFICATION	Fee Paid \$235.00
I hereby affirm und	er penalty of perjury that information provided	on this form is

true to the best of my knowledge and belief, false statements made herein are punishable as a Class A misdemeanor pursuant to Section 210.45 of the Penal Law. As a condition to the issuance of a permit, the applicant accepts full legal responsibility for all damage, direct or indirect, or whatever nature, and by whomever suffered, arising out of the project described here-in and agrees to indemnify and save harmless the Town of Carmel from suits, actions, damages and costs of every name and description resulting from the said project.

Duff Lank Q-SIGNATUR

4-25-2022 DATE

Short Environmental Assessment Form Part 1 - Project Information

Instructions for Completing

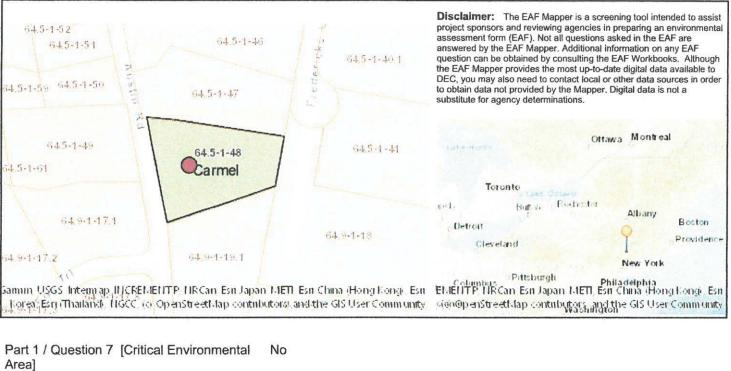
Part 1 – Project Information. The applicant or project sponsor is responsible for the completion of Part 1. Responses become part of the application for approval or funding, are subject to public review, and may be subject to further verification. Complete Part 1 based on information currently available. If additional research or investigation would be needed to fully respond to any item, please answer as thoroughly as possible based on current information.

Complete all items in Part 1. You may also provide any additional information which you believe will be needed by or useful to the lead agency; attach additional pages as necessary to supplement any item.

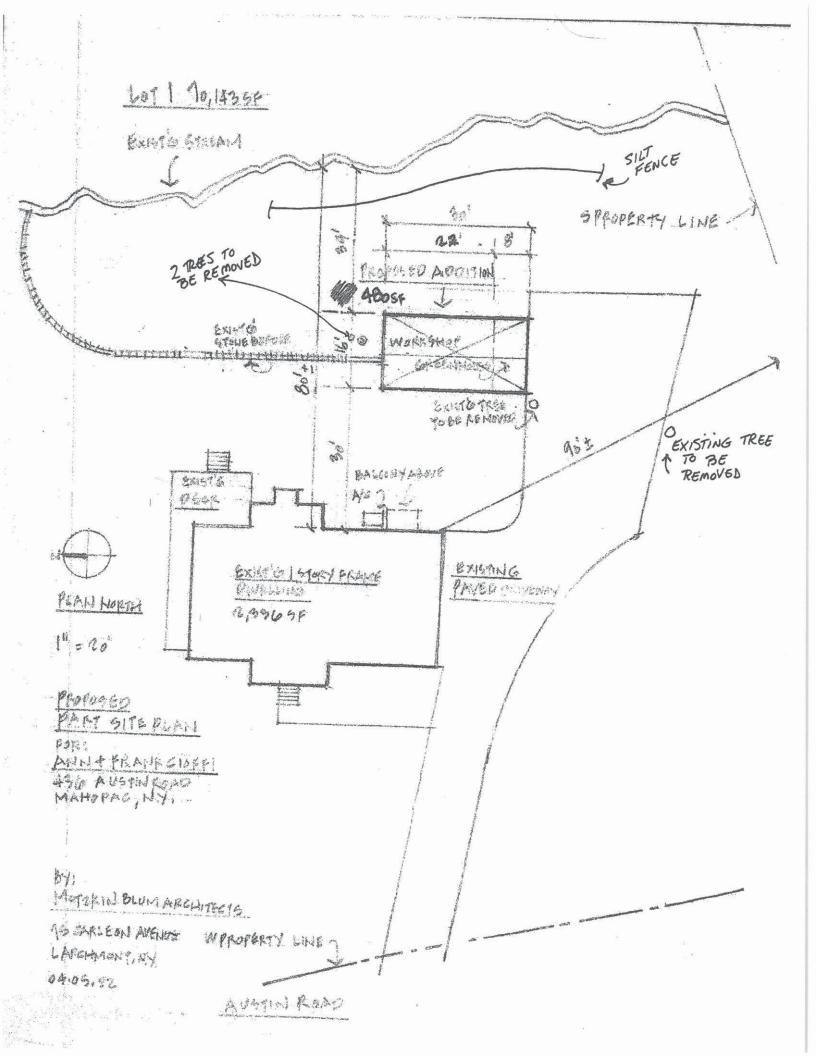
Dart 1 Draiget and Sponsor Information			
Part 1 – Project and Sponsor Information			
Name of Action or Project:			
Workshop and Greenhouse			
Project Location (describe, and attach a location map):			
436 Austin Rd. Mahopac NY 10541			
Brief Description of Proposed Action:		**************************************	
Wood framed building on a cement block foundation, gable roof. South facing end 8'x16' to house greenhouse for my plant collection. Remaining 22'x16' for w	oodworking shop, personal u	80	
		J.	
Name of Applicant or Sponsor:	Telephone: 9144906821		
Frank A, Cioffi	E-Mail: murecons@optor	@optonline.net	
Address:			
436 Austin Rd.			
City/PO:	State:	Zip Code:	
Mahopac	NY	10541	
 Does the proposed action only involve the legislative adoption of a plan, loca administrative rule, or regulation? If Yes, attach a narrative description of the intent of the proposed action and the en may be affected in the municipality and proceed to Part 2. If no, continue to quest 	nvironmental resources th	at NO YES	
2. Does the proposed action require a permit, approval or funding from any othe If Yes, list agency(s) name and permit or approval: Town of Carmel Building Dept	r government Agency?	NO YES	
 a. Total acreage of the site of the proposed action? b. Total acreage to be physically disturbed? c. Total acreage (project site and any contiguous properties) owned or controlled by the applicant or project sponsor? 	1.6 acres .11 acres 1.6 acres		
4. Check all land uses that occur on, are adjoining or near the proposed action:			
5. Urban Rural (non-agriculture) Industrial Commercia	1 🗹 Residential (subur	ban)	
Forest Agriculture Aquatic Other(Spec			
Parkland			

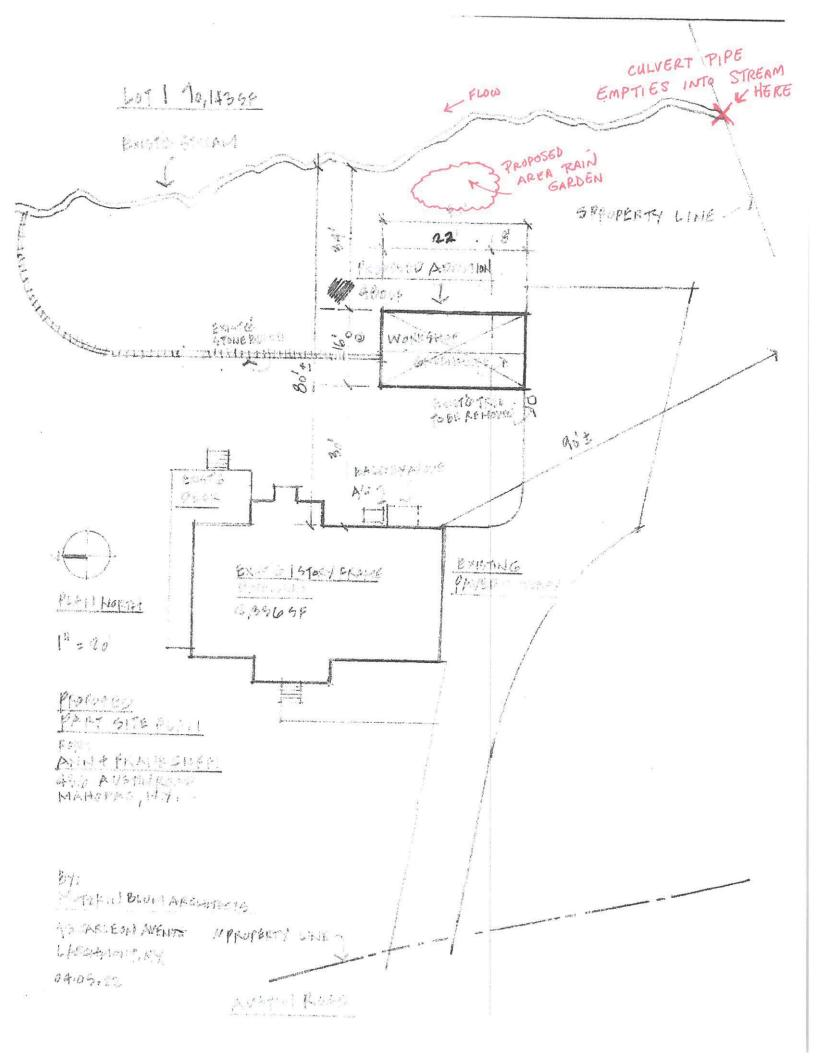
5. Is the proposed action,	NO	YES	N/A
a. A permitted use under the zoning regulations?		~	
b. Consistent with the adopted comprehensive plan?			
6. Is the proposed action consistent with the predominant character of the existing built or natural landscape?		NO	YES
o. To the proposed denois consistent with the predominant endracter of the existing built of natural fandscape?			V
7. Is the site of the proposed action located in, or does it adjoin, a state listed Critical Environmental Area?		NO	YES
If Yes, identify:		V	
		NO	YES
8. a. Will the proposed action result in a substantial increase in traffic above present levels?			
b. Are public transportation services available at or near the site of the proposed action?			
c. Are any pedestrian accommodations or bicycle routes available on or near the site of the proposed action?			
9. Does the proposed action meet or exceed the state energy code requirements?		NO	YES
If the proposed action will exceed requirements, describe design features and technologies:	ſ		
		\square	V
10. Will the proposed action connect to an existing public/private water supply?		NO	YES
If No, describe method for providing potable water:			
Water for plants via hose connected to existing house bib.		V	\square
11. Will the proposed action connect to existing wastewater utilities?			
	-	NO	YES
If No, describe method for providing wastewater treatment:			
12. a. Does the project site contain, or is it substantially contiguous to, a building, archaeological site, or district which is listed on the National or State Register of Historic Places, or that has been determined by the		NO	YES
Commissioner of the NYS Office of Parks, Recreation and Historic Preservation to be eligible for listing on the		~	
State Register of Historic Places?			
b. Is the project site, or any portion of it, located in or adjacent to an area designated as sensitive for archaeological sites on the NY State Historic Preservation Office (SHPO) archaeological site inventory?			
13. a. Does any portion of the site of the proposed action, or lands adjoining the proposed action, contain wetlands or other waterbodies regulated by a federal, state or local agency?		NO	YES
b. Would the proposed action physically alter, or encroach into, any existing wetland or waterbody?			
If Yes, identify the wetland or waterbody and extent of alterations in square feet or acres:	F	V	
	_		


14. Identify the typical habitat types that occur on, or are likely to be found on the project site. Check all that apply		
Shoreline Forest Agricultural/grasslands Early mid-successional		
Wetland Urban Suburban		
15. Does the site of the proposed action contain any species of animal, or associated habitats, listed by the State or	NO	YES
Federal government as threatened or endangered? Northern Long-eared Bat, Ti		
		V
16. Is the project site located in the 100-year flood plan?	NO	YES
17. Will the proposed action create storm water discharge, either from point or non-point sources?	NO	YES
If Yes,		
a. Will storm water discharges flow to adjacent properties?		
b. Will storm water discharges be directed to established conveyance systems (runoff and storm drains)? If Yes, briefly describe:		
It res, otherly describe:		
18. Does the proposed action include construction or other estivities that a 11 to 1 to 1		
18. Does the proposed action include construction or other activities that would result in the impoundment of water or other liquids (e.g., retention pond, waste lagoon, dam)?	NO	YES
If Yes, explain the purpose and size of the impoundment:		
19. Has the site of the proposed action or an adjoining property been the location of an active or closed solid waste	NO	YES
management facility?	NO	TES
If Yes, describe:		
3		
20 Headle it ful		
20.Has the site of the proposed action or an adjoining property been the subject of remediation (ongoing or completed) for hazardous waste?	NO	YES
If Yes, describe:		
	1	
I CERTIFY THAT THE INFORMATION PROVIDED ABOVE IS TRUE AND ACCURATE TO THE BE MY KNOWLEDGE		
MY KNOWLEDGE	ST OF	
Applicant/sponsor/name. Frank A. Cloffi		
Applicant/sponsor/name: Frank A. Cloffi Date: 4-25-2022		
Signature: Manhall affr Title: Homeowner		
C 4/		

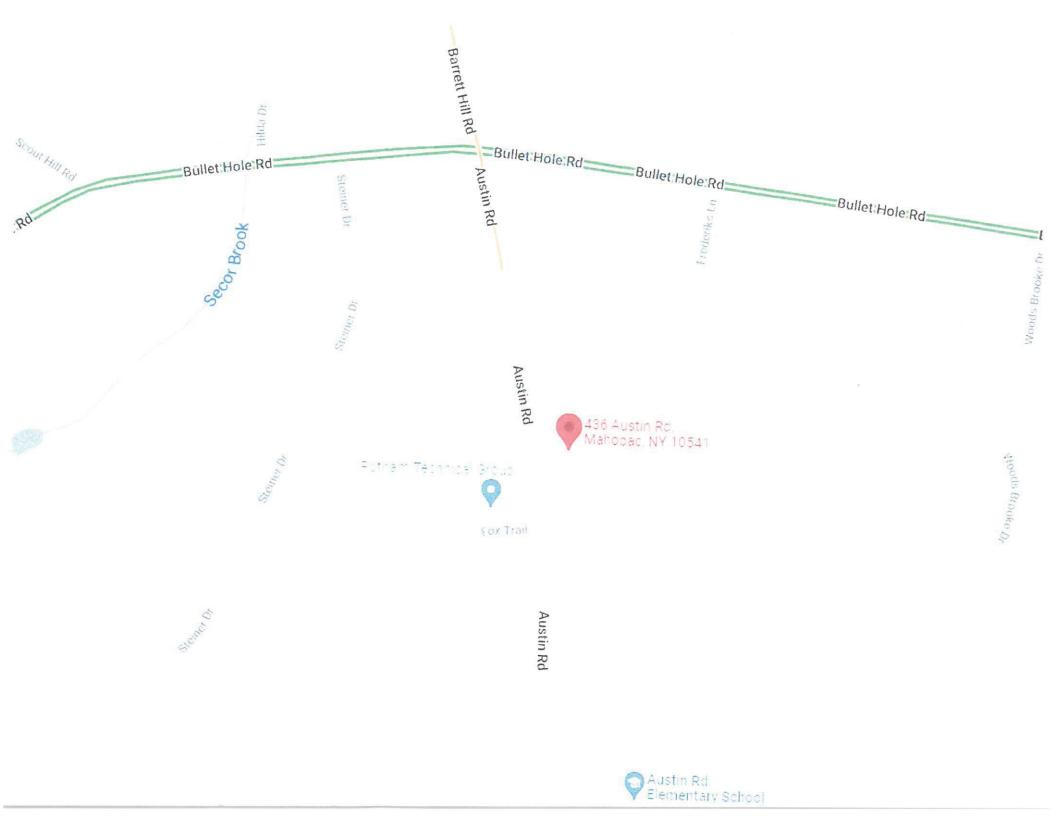


Area]	
Part 1 / Question 12a [National or State Register of Historic Places or State Eligible Sites]	No
Part 1 / Question 12b [Archeological Sites]	No
Part 1 / Question 13a [Wetlands or Other Regulated Waterbodies]	Yes - Digital mapping information on local and federal wetlands and waterbodies is known to be incomplete. Refer to EAF Workbook.
Part 1 / Question 15 [Threatened or Endangered Animal]	Yes
Part 1 / Question 15 [Threatened or Endangered Animal - Name]	Northern Long-eared Bat, Timber Rattlesnake
Part 1 / Question 16 [100 Year Flood Plain]	No
Part 1 / Question 20 [Remediation Site]	No









NEW YORK STATE DEPARTMENT OF ENVIRONMENTAL CONSERVATION

N

Environmental Resource Mapper

Search

	Search by Location
43	6 Austin Rd, Mahopac, NY, 10541
	search clear
	Address Municipalities Place Names Counties Zip Codes

Tools

Layers and Legend

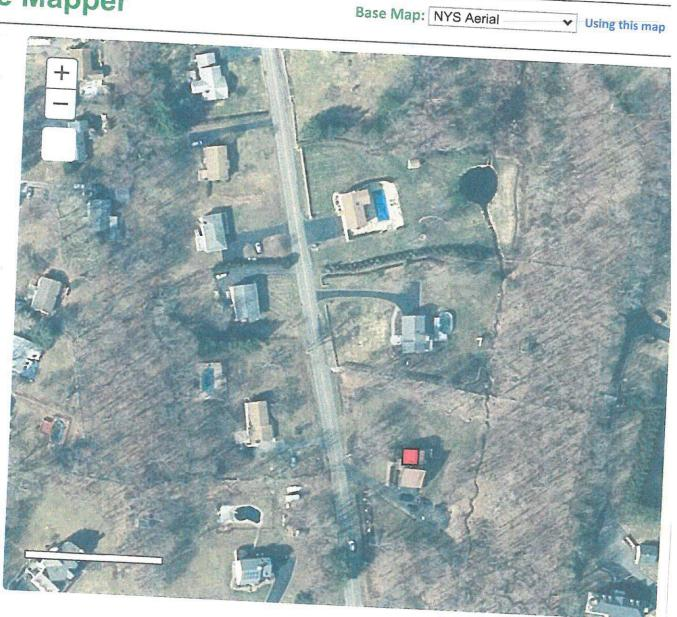
Other Wetland Layers

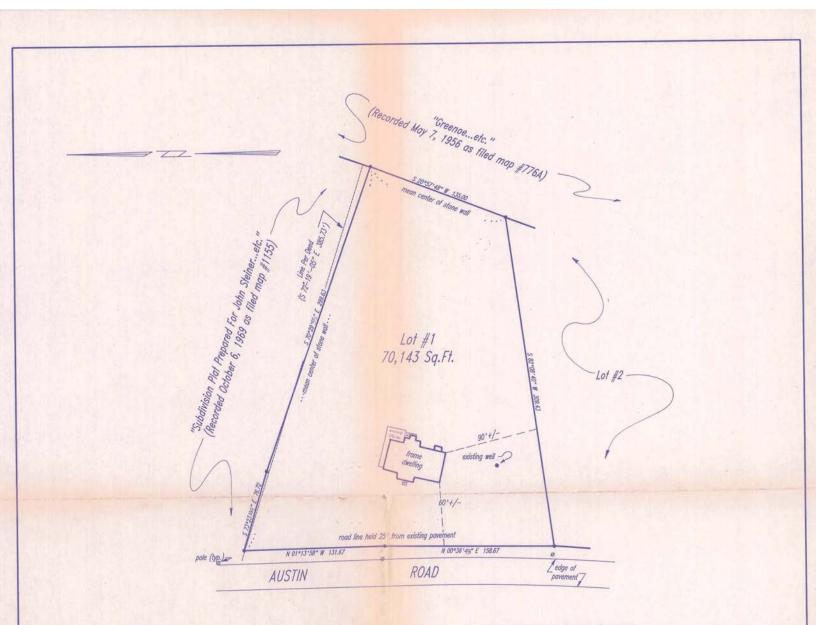
Reference Layers

Tell Me More...

Need A Permit?

Contacts





Certifications indicated hereon signify that this survey was prepared in accordance with the existing Code of Practice for Land Surveys adopted by the New York State Association of Professional Land Surveyors, Inc. Said certifications shall run only to the persons for whom the survey is prepared and on their behalf to the tille company, governmental agency, and/or lending institution listed hereon, and to the assignees of the lending institution. Certifications are not transferable to additional institutions or subsequent owners.

Copies from the original of this survey map not marked with an original of the land surveyor's inked or his embassed seal shall not be considered to be valid true copies.

Unauthorized alteration or addition to a survey map bearing a licensed land surveyor's seal is a violation of Section 7209, Subdivision 2, of the New York State Education Law.

Underground structures, if any, not shown hereon.

Field work completed - January 5, 1987 Map prepared - May II, 1987

CASHIN ASSOCIATES, P.C. ENGINEERS – ARCHITECTS – SURVEYORS ROUTE 52 CARMEL, NEW YORK 10512 914-225-8088

SURVEY OF PROPERTY PREPARED FOR



SITUATE IN TOWN OF CARMEL COUNTY OF PUTNAM STATE OF NEW YORK

SCALE 1" = 50'

CERTIFIED TO: M.J.P. Builders, Inc.

N NICHOLAS G. CHAPIS,L.S. NEW YORK STATE LICENSE #049330

870131