ROBERT LAGA Chairman

NICHOLAS FANNIN Vice Chairman

RICHARD FRANZETTI, P.E. *Wetland Inspector*

ROSE TROMBETTA Secretary

TOWN OF CARMEL

ENVIRONMENTAL CONSERVATION BOARD



60 McAlpin Avenue Mahopac, New York 10541 Tel. (845) 628-1500 - Ext. 190 www.ci.carmel.ny.us

BOARD MEMBERS

Edward Barnett Anthony Federice

ENVIRONMENTAL CONSERVATION BOARD AGENDA

OCTOBER 5, 2023 - 7:30 P.M.

ELIGIBLE FOR A PERMIT

APPLICANT	ADDRESS	TAX MAP #	COMMENTS
1. Messner, Warren & Angela	44 Sycamore Road	76.5-1-28	Replace Boathouse, Dock, Deck & Stonewall

SUBMISSION OF AN APPLICATION OR LETTER OF PERMISSION

2. Weiss, Abie (Success Realty LLC)	11 Sunset Blvd	54.19-1-11	Planning Board Referral (Clean-up, Rain Garden & Stabilization)
3. Marks, Barry	96 MacGregor Drive	64.17-1-47	Regrading, Install Patio & Retaining Walls

MISCELLANEOUS

4. Minutes - 8/3/23

ROBERT LAGA Chairman

NICHOLAS FANNIN Vice Chairman

RICHARD FRANZETTI Wetland Inspector

ROSE TROMBETTA Secretary

TOWN OF CARMEL ENVIRONMENTAL CONSERVATION BOARD

CARMER AN

60 McAlpin Avenue Mahopac, New York 10541 Tel. (845) 628-1500 - Ext. 190 www.ci.carmel.ny.us

BOARD MEMBERS

Edward Barnett Anthony Federice

APPLICATION FOR WETLAND PERMIT OR LETTER OF PERMISSION

Name of Applicant: Abie Weiss

Address of Applicant: 11 Sunset Boulevard, Carmel, New York 10512 Email: yawrealty@gmail.com

Telephone# (917) 846-6531 Name and Address of Owner if different from Applicant:

Same-as-above

Property Address: 11 Sunset Boulevard, Carmel, New York 10512

Agency Submitting Application if Applicable: Not-Applicable

Location of Wetland: On adjacent property in the rear of the above-noted property. Work within wetlands adjacent area

Size of Work Section & Specific Location: <u>all work in adjacent area</u> approximately 0.06 acres

Will Project Utilize State Owned Lands? If Yes, Specify: No.

Type and extent of work (feet of new channel, yards of material to be removed, draining, dredging, filling, etc). A brief description of the regulated activity (attach supporting details).

No filling of property only top-dressing,, as needed clean-up property, construct rain garden, construct split rail fence with wetlands markers, remove chicken coop

landscaping, construct masonry block fire pit, gravel sitting area and stabilization (seed & hay)

Proposed Start Date: October 2023 Anticipated Completion Date: November 2023 Fee Paid \$ 500.00

CERTIFICATION

I hereby affirm under penalty of perjury that information provided on this form is true to the best of my knowledge and belief, false statements made herein are punishable as a Class A misdemeanor pursuant to Section 210.45 of the Penal Law. As a condition to the issuance of a permit, the applicant accepts full legal responsibility for all damage, direct or indirect, or whatever nature, and by whomever suffered, arising out of the project described here-in and agrees to indemnify and save harmless the Town of Carmel from suits, actions, damages and costs of every name and description resulting from the said project.

(1 lup

October 2, 2023

Tax Map # ^{54.19-1-11}

DATE

Short Environmental Assessment Form Part 1 - Project Information

Instructions for Completing

Part 1 – Project Information. The applicant or project sponsor is responsible for the completion of Part 1. Responses become part of the application for approval or funding, are subject to public review, and may be subject to further verification. Complete Part 1 based on information currently available. If additional research or investigation would be needed to fully respond to any item, please answer as thoroughly as possible based on current information.

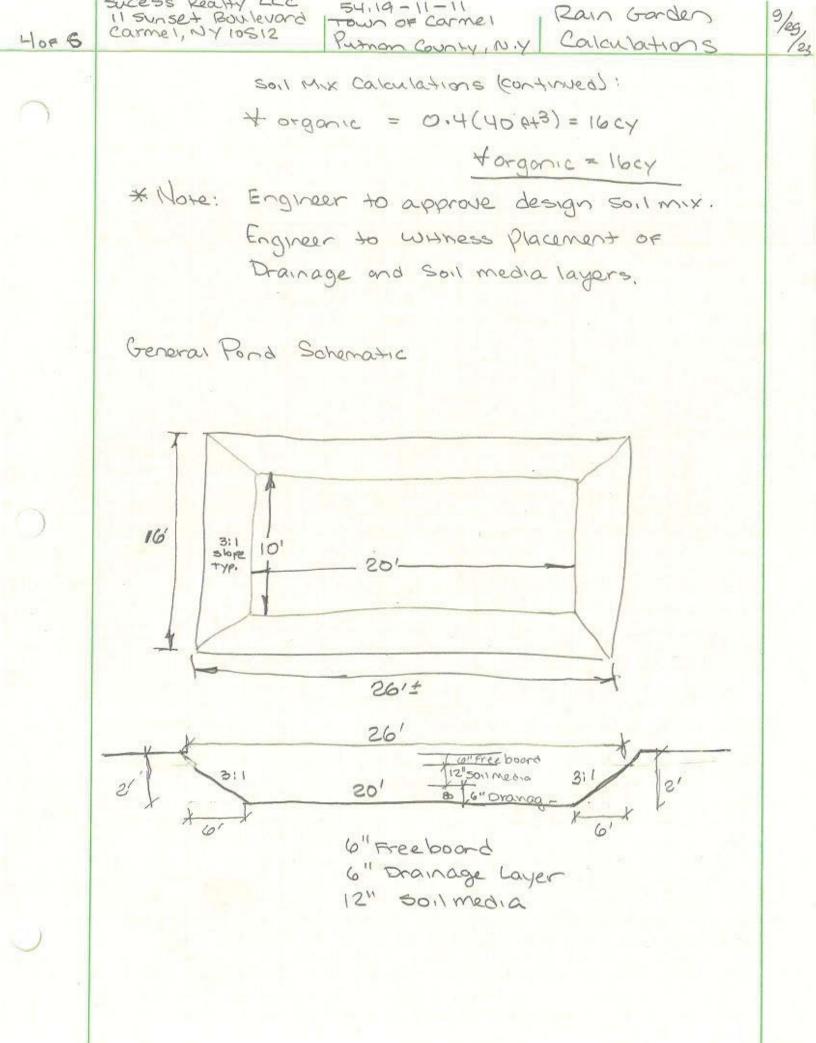
Complete all items in Part 1. You may also provide any additional information which you believe will be needed by or useful to the lead agency; attach additional pages as necessary to supplement any item.

Part 1 – Project and Sponsor Information				
Name of Action or Project:				
11 Sunset Boulevard, Carmel, New York 10512				
Project Location (describe, and attach a location map):				
1 Sunset Boulevard, Carmel, New York 10512 (Town of Carmel Tax Lot 54.19-1-11				
Brief Description of Proposed Action:				
Minor re-grading (topdressing), clean-up and seed and hay.				
Name of Applicant or Sponsor:	Telephone: (917) 846-65	32		
Abie Weiss	E-Mail: yawrealty@gmail	l.com		
Address:				
11 Sunset Boulevard				
City/PO: Carmel	State: New York	Zip C 10512	ode:	
1. Does the proposed action only involve the legislative adoption of a plan, loca		10312	NO	VEC
administrative rule, or regulation?		-	NO	YES
If Yes, attach a narrative description of the intent of the proposed action and the e may be affected in the municipality and proceed to Part 2. If no, continue to ques		at		\checkmark
2. Does the proposed action require a permit, approval or funding from any other			NO	YES
If Yes, list agency(s) name and permit or approval: Town of Carmel Planning Board - Town of Carmel Environmental Bo	Regrading Permit pard			\checkmark
3. a. Total acreage of the site of the proposed action?	0.84 acres 0.06 acres None acres	1		
4. Check all land uses that occur on, are adjoining or near the proposed action:				
5. Urban 🗌 Rural (non-agriculture) 🗌 Industrial 🔲 Commercia	al 🗹 Residential (subur	rban)		
Forest Agriculture Aquatic Other(Spec	cify):			
Parkland				

a. A permitted use under the zoning regulations? Image: Consistent with the adopted comprehensive plan? Image: Consistent with the predominant character of the existing built or natural landscape? NO YES 6. Is the proposed action consistent with the predominant character of the existing built or natural landscape? Image: Construct on the proposed action located in, or does it adjoin, a state listed Critical Environmental Area? NO YES 7. Is the site of the proposed action located in, or does it adjoin, a state listed Critical Environmental Area? NO YES If Yes, identify: Image: Construct on the proposed action located in, or does it adjoin, a state listed Critical Environmental Area? Image: Construct on the proposed action located in, or does it adjoin, a state listed Critical Environmental Area? NO YES
6. Is the proposed action consistent with the predominant character of the existing built or natural landscape? NO YES 7. Is the site of the proposed action located in, or does it adjoin, a state listed Critical Environmental Area? NO YES If Yes, identify: Image: Comparison of the proposed action located in, or does it adjoin, a state listed Critical Environmental Area? NO YES
 6. Is the proposed action consistent with the predominant character of the existing built or natural landscape? 7. Is the site of the proposed action located in, or does it adjoin, a state listed Critical Environmental Area? NO YES
7. Is the site of the proposed action located in, or does it adjoin, a state listed Critical Environmental Area? NO YES If Ves. identify: If Ves. identify: If Ves. identify: If Ves. identify:
If Ves identify:
If Yes, identify:
NO YES
8. a. Will the proposed action result in a substantial increase in traffic above present levels?
b. Are public transportation services available at or near the site of the proposed action?
c. Are any pedestrian accommodations or bicycle routes available on or near the site of the proposed
9. Does the proposed action meet or exceed the state energy code requirements? NO YES
If the proposed action will exceed requirements, describe design features and technologies:
No Change to the existing dwelling on-site
10. Will the proposed action connect to an existing public/private water supply? NO YES
If No, describe method for providing potable water:
11. Will the proposed action connect to existing wastewater utilities? NO YES
If No, describe method for providing wastewater treatment:
Existing sewer lateral unchanged
12. a. Does the project site contain, or is it substantially contiguous to, a building, archaeological site, or district NO YES
which is listed on the National or State Register of Historic Places, or that has been determined by the Commissioner of the NYS Office of Parks, Recreation and Historic Preservation to be eligible for listing on the
State Register of Historic Places?
b. Is the project site, or any portion of it, located in or adjacent to an area designated as sensitive for
archaeological sites on the NY State Historic Preservation Office (SHPO) archaeological site inventory?
13. a. Does any portion of the site of the proposed action, or lands adjoining the proposed action, contain wetlands or other waterbodies regulated by a federal, state or local agency? NO YES
b. Would the proposed action physically alter, or encroach into, any existing wetland or waterbody?
If Yes, identify the wetland or waterbody and extent of alterations in square feet or acres:

□Shoreline □ Forest □ Agricultural/grasslands □ Early mid-successional ☑Wetland □ Urban ☑ Suburban 15. Does the site of the proposed action contain any species of animal, or associated habitats, listed by the State or NC		
15. Does the site of the proposed action contain any species of animal, or associated habitats, listed by the State or NC		
) V	
	1	ΈS
Federal government as threatened or endangered?] [\checkmark
16. Is the project site located in the 100-year flood plan? NC) Y	ΈS
] [
17. Will the proposed action create storm water discharge, either from point or non-point sources?) Y	ΈS
If Yes,] [
a. Will storm water discharges flow to adjacent properties?] [
b. Will storm water discharges be directed to established conveyance systems (runoff and storm drains)? If Yes, briefly describe:] [
18. Does the proposed action include construction or other activities that would result in the impoundment of water or other liquids (e.g., retention pond, waste lagoon, dam)?) Y	YES
If Yes, explain the purpose and size of the impoundment:	1 Г	
	┙╷┖	
19. Has the site of the proposed action or an adjoining property been the location of an active or closed solid waste NC) Y	ΈS
management facility? If Yes, describe:	. _	
Inactive solid waste Landfill - Carmel Route 6 Solid Waste Id 40572, Class N - inactive hazardous waste number 340016		\checkmark
20.Has the site of the proposed action or an adjoining property been the subject of remediation (ongoing or NC) Y	ΈS
completed) for hazardous waste? If Yes, describe:		
] [
I CERTIFY THAT THE INFORMATION PROVIDED ABOVE IS TRUE AND ACCURATE TO THE BEST C MY KNOWLEDGE)F	
Applicant/sponsor/name: Avie Weiss Date: October 2, 2023		
Signature:		_

.



Page SOFG success reality 116 11 Sunset Boulevard Carmel, N.Y. 10512

54,19-1-11 Town of Carmel Putnam Caunty, NIY. Ran Gorden Calculations

ng

123

" Landscaping.

A successful tain garden needs native plants and uptake pollutants. Plants should be hardy in wet/dry conditions. The goal in Planting is to create a thriving and attractive Planting bed. Plants must be container grown with well established root system the attached table 5.11 provides a list or suggested plantings.

* rain gardens will not be seeded.

** bed area to covered with shredded handwood mulich not to exceed 2" thick *** mulch and plantings to be approved by

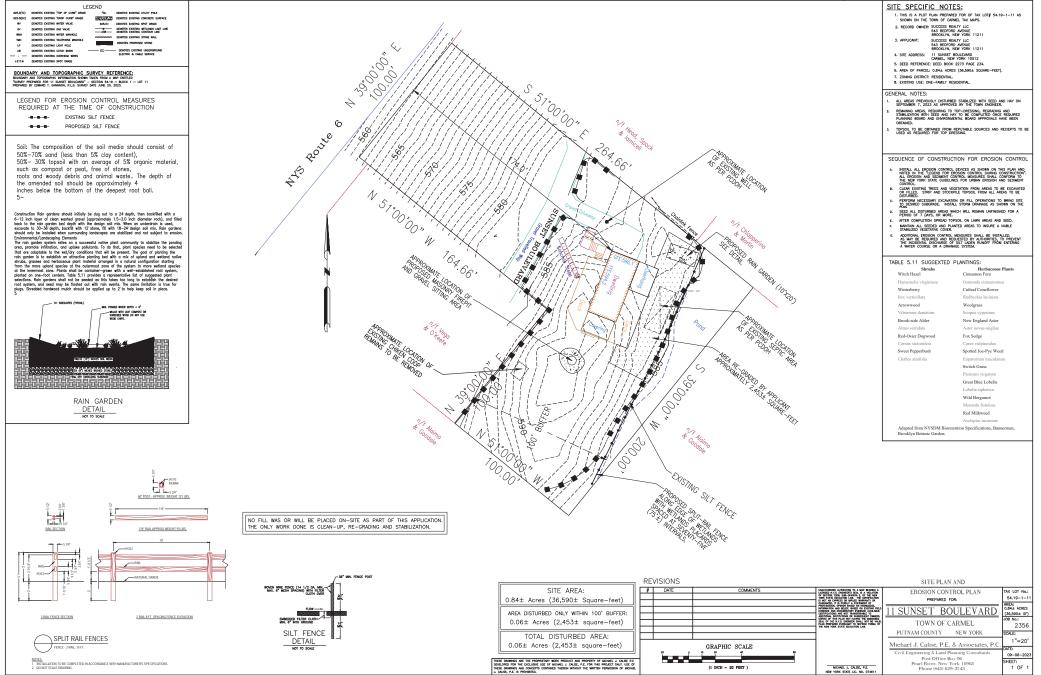
engreer.

Page_	Il sunset Boulevord	54.19-1-11 Town of Carme 1	Rain Garden	3/29/
6076	Cormer, NY 10512	Ruman County, NY 10512	Calculations	129

Shrubs	Herbaceous Plants
Witch Hazel	Cinnamon Fern
Hamemelis virginiana	Osmunda cinnamomea
Winterberry	Cutleaf Coneflower
llex verticillata	Rudbeckia laciniata
Arrowwood	Woolgrass
Viburnum dentatum	Scirpus cyperinus
Brook-side Alder	New England Aster
Alnus serrulata	Aster novae-angliae
Red-Osier Dogwood	Fox Sedge
Cornus stolonifera	Carex vulpinoidea
Sweet Pepperbush Clethra alnifolia	Spotted Joe-Pye Weed
	Eupatorium maculatum
	Switch Grass
	Panicum virgatum
	Great Blue Lobelia
	Lobelia siphatica
	Wild Bergamot
	Monarda fistulosa
	Red Milkweed
	Asclepias incarnate

•

12



11 SUNSET BUT DUT DUAN DWG



57 Route 6 Suite 208 Baldwin Place, New York 10505 (914) 479-2537/Fax: (914) 293-0094 www.landworkcontractors.com

Construction Sequence for Wetland Permit Application: 96 Macgregor Drive

Mahopac, New York 10541

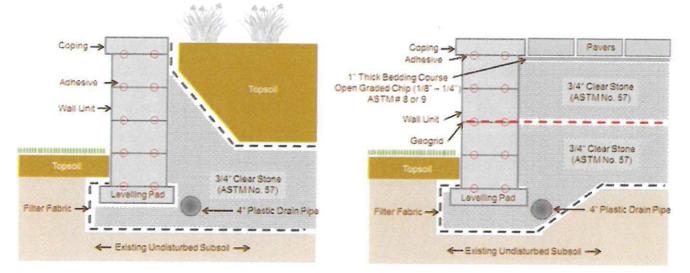
- 1. Install silt fence as shown on plan.
- 2. Excavate and remove the stump at the bottom of the slope.
- 3. Excavate the footprint for the footings for 3 new retaining walls. Each retaining wall will be approximately 50' long x 4' tall each.
- 4. Install and compact a crushed gravel sub-base for each of the retaining walls. Install a 4" perforated PVC drain pipe behind the first course of the retaining walls. Cover the pipe with crushed gravel and filter fabric. The pipe will outlet on the right side face of each retaining wall. Construct the retaining walls using Unilock Concord XL wall block and Unilock Concord coping.
- 5. Install geogrid reinforcement above the third and sixth course of the retaining wall.
- 6. Supply and spread approximately 60 cubic yards of topsoil in between the retaining walls and over the disturbed lawn areas.
- Construct a three sided retaining wall using Unilock Concord XL retaining wall block to frame the proposed patio area. The proposed patio area will be approximately 15'x25' using Unilock Treo Permeable Pavers.
- 8. The patio base will be made up of 8" layer of 2" crushed gravel, 3" layer of ³/₄" crushed gravel and 1" layer of ¹/₄" chip stone setting base.
- 9. Rake and re-seed all disturbed lawn areas from construction equipment.
- 10. Clean up and remove all construction debris off site.
- 11. Remove the silt fence after grass seed has established.

If you have any questions or concerns, please don't hesitate to contact me.

Regards, Joe Ruggiero President, Landwork Contractors, Inc. Cell: (914) 646-4846 joe@landworkcontractors.com



57 Route 6 Suite 208 Baldwin Place, New York 10505 (914) 479-2537/Fax: (914) 293-0094 www.landworkcontractors.com



ROBERT LAGA Chairman

NICHOLAS FANNIN Vice Chairman

RICHARD FRANZETTI Wetland Inspector

ROSE TROMBETTA Secretary

TOWN OF CARMEL ENVIRONMENTAL CONSERVATION BOARD

BOARD MEMBERS

Edward Barnett Anthony Federice Nicole Sedran

60 McAlpin Avenue Mahopac, New York 10541 Tel. (845) 628-1500 - Ext. 190 www.ci.carmel.ny.us

APPLICATION FOR WETLAND PERMIT OR LETTER OF PERMISSION

Name of Applicant:	Barry Marks		
		Email: 61bmarks @ Smail. com	•
	0	() f Owner if different from Applicant:	
g			

Tax Map # 64, 17 Property Address: 96 Ma ve Agency Submitting Application if A MacGressi Location of Wetland: Locke Size of Work Section & Specific Location: Will Project Utilize State Owned Lands? If Yes, Specify: NO

Type and extent of work (feet of new channel, yards of material to be removed, draining, dredging, filling, etc). A brief description of the regulated activity (attach supporting details).

AINING WALL CONSTRUCTION BLE PATIO CONSTRUCTION

Proposed Start Date: OCT. 2023 Anticipated Completion Date: MOV. 2023 Fee Paid \$ 800.00- 7d

CERTIFICATION

I hereby affirm under penalty of perjury that information provided on this form is true to the best of my knowledge and belief, false statements made herein are punishable as a Class A misdemeanor pursuant to Section 210.45 of the Penal Law. As a condition to the issuance of a permit, the applicant accepts full legal responsibility for all damage, direct or indirect, or whatever nature, and by whomever suffered, arising out of the project described here-in and agrees to indemnify and save harmless the Town of Carmet from suits, actions, damages and costs of every name and description resulting from the said project.

TIPE

Short Environmental Assessment Form Part 1 - Project Information

Instructions for Completing

Part 1 – Project Information. The applicant or project sponsor is responsible for the completion of Part 1. Responses become part of the application for approval or funding, are subject to public review, and may be subject to further verification. Complete Part 1 based on information currently available. If additional research or investigation would be needed to fully respond to any item, please answer as thoroughly as possible based on current information.

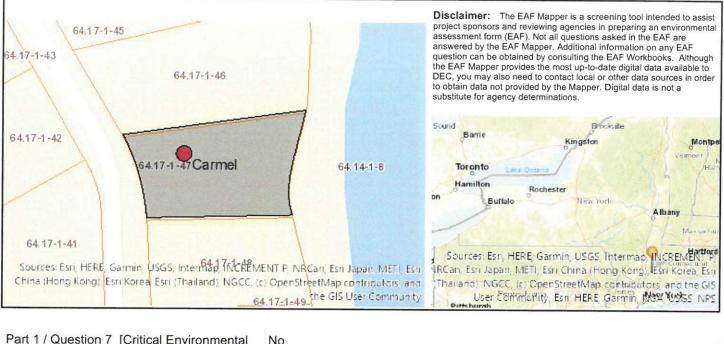
Complete all items in Part 1. You may also provide any additional information which you believe will be needed by or useful to the lead agency; attach additional pages as necessary to supplement any item.

Name of Action or Project: Retaining wall and paic construction Project Location (describe, and attach a location map): 96 MacGregor Drive. Mahopac, NY 10541 Brief Description of Proposed Action: See attached proposal. No tree cutting Fuel and storage of equipment will occur 100' off of take. Name of Applicant or Sponsor: Barry Marks Address: 96 MacGregor Drive City/PO: 9 m Ak of Action or the intent of the proposed action of a plan, local law, ordinance, administrative rule, or regulation? 1. Does the proposed action of the intent of the proposed action and the environmental resources that may be affected in the municipality and proval or funding from any other government Agency? NO YES 1. Total acreage of the site of the proposed action? 0.477 acres a. Total acreage of the site of the proposed action? 0.477 acres b. Total acreage of the site of the proposed action? 0.477 acres c. Total acreage of the site of the proposed action? 0.477 acres b. Total acreage of the site of the proposed action? acres c. Total acreage of the site of the proposed action? acres c. Total acreage of the site of the proposed action? acres c. Total acreage of the site of the proposed a	Part 1 – Project and Sponsor Information			
Retaining wall and patio construction Project Location (describe, and attach a location map): 96 MacGregor Drive, Mahopac, NY 10541 Brief Description of Proposed Action: See attached proposal. No tree cutting Fuel and storage of equipment will occur 100' off of lake. Name of Applicant or Sponsor: Barry Marks Address: 96 MacGregor Drive City/PO: q MAK of pace 1. Does the proposed action only involve the legislative adoption of a plan, local law, ordinance, administrative rule, or regulation? If Yes, attach a narrative description of the intent of the proposed action and the environmental resources that may be affected in the municipality and proceed to Part 2. If no, continue to question 2. 2. Does the proposed action require a permit, approval or funding from any other government Agency? If Yes, list agency(s) name and permit or approval: 3. a. Total acreage of the site of the proposed action? b. Total acreage of the site of the proposed action? c. Total acreage of be she on project sponsor? acres 4. Check all land uses that occur on, are adjoining or near the proposed action:				
Project Location (describe, and attach a location map): 96 MacGregor Drive, Mahopac, NY 10541 Brief Description of Proposed Action: See attached proposal. No tree cutting Fuel and storage of equipment will occur 100' off of lake. Name of Applicant or Sponsor: Barry Marks Address: 96 MacGregor Drive City/Poc City/Poc 1. Does the proposed action only involve the legislative adoption of a plan, local law, ordinance, administrative rule, or regulation? If Yes, attach a narrative description of the intent of the proposed action and the environmental resources that may be affected in the municipality and proceed to Part 2. If no, continue to question 2. 2. Does the proposed action require a permit, approval or funding from any other government Agency? If Yes, list agency(s) name and permit or approval: 3. a. Total acreage of the site of the proposed action? b. Total acreage (project site and any contiguous properties) owned or controlled by the applicant or project sponsor? acres 4. Check all land uses that occur on, are adjoining or near the proposed action:	Name of Action or Project:	CONTRACTOR DE LA CONTRACT	5400 - E	
96 MacGregor Drive, Mahopac, NY 10541 Brief Description of Proposed Action: See attached proposal. No tree cutting Fuel and storage of equipment will occur 100' off of lake. Name of Applicant or Sponsor: Barry Marks Barry Marks Beddergegor Drive City/PO: q M A h φ β μc 1. Does the proposed action only involve the legislative adoption of a plan, local law, ordinance, administrative rule, or regulation? NO If Yes, attach a narrative description of the intent of the proposed action and the environmental resources that may be affected in the municipality and proceed to Part 2. If no, continue to question 2. NO YES If Yes, list agency(s) name and permit or approval: 0.477 acres Image: Control of the steed of the proposed action? 0.477 acres a. Total acreage of the site of the proposed action? 0.477 acres acres . A. Total acreage (project site and any contiguous properties) owned or controlled by the applicant or project sponsor? acres . . 4. Check all land uses that occur on, are adjoining or near the proposed action: 	Retaining wall and patio construction			
Brief Description of Proposed Action: See attached proposal. No tree cutting Fuel and storage of equipment will occur 100' off of lake. Name of Applicant or Sponsor: Barry Marks Address: 96 MacGregor Drive City/PO: MAR of PAC State: MY I. Does the proposed action only involve the legislative adoption of a plan, local law, ordinance, administrative rule, or regulation? If Yes, attach a narrative description of the intent of the proposed action and the environmental resources that may be affected in the municipality and proceed to Part 2. If no, continue to question 2. 2. Does the proposed action require a permit, approval or funding from any other government Agency? If Yes, list agency(s) name and permit or approval: 3. a. Total acreage of the site of the proposed action? 0.477 acres b. Total acreage (project site and any contiguous properties) owned or controlled by the applicant or project sponsor? acres 4. Check all land uses that occur on, are adjoining or near the proposed action:	Project Location (describe, and attach a location map):			
See attached proposal. No tree cutting Fuel and storage of equipment will occur 100' off of lake. Name of Applicant or Sponsor: Telephone: 914-506-2680 Barry Marks E-Mail: 61bmarks@gmail.com Address: 96 MacGregor Drive City/PO: X q MAK_pAc 1. Does the proposed action only involve the legislative adoption of a plan, local law, ordinance, administrative rule, or regulation? If Yes, attach a narrative description of the intent of the proposed action and the environmental resources that may be affected in the municipality and proceed to Part 2. If no, continue to question 2. 2. Does the proposed action require a permit, approval or funding from any other government Agency? NO Y Fes, list agency(s) name and permit or approval: Image: Control acreage of the site of the proposed action? 0.477 acres 3. a. Total acreage to be physically disturbed? acres acres c. Total acreage (project site and any contiguous properties) owned or controlled by the applicant or project sponsor? acres 4. Check all land uses that occur on, are adjoining or near the proposed action: acres	96 MacGregor Drive, Mahopac, NY 10541			
Name of Applicant or Sponsor: Telephone: 914-506-2680 Barry Marks E-Mail: 61bmarks@gmail.com Address: 96 MacGregor Drive City/PO: State: Zip Code: q M A & p A I & Y 1. Does the proposed action only involve the legislative adoption of a plan, local law, ordinance, administrative rule, or regulation? NO YES If Yes, attach a narrative description of the intent of the proposed action and the environmental resources that may be affected in the municipality and proceed to Part 2. If no, continue to question 2. NO YES If Yes, attach a narrative description of the intent of function from any other government Agency? NO YES 2. Does the proposed action require a permit, approval or funding from any other government Agency? NO YES If Yes, sita agency(s) name and permit or approval: I I I 3. a. Total acreage of the site of the proposed action? 0.477 acres acres c. Total acreage (project site and any contiguous properties) owned or controlled by the applicant or project sponsor? acres acres 4. 4. Check all land uses that occur on, are adjoining or near the proposed action: I Acres I I	Brief Description of Proposed Action:	-		
Barry Marks E-Mail: <u>61bmarks@gmail.com</u> Address: 96 MacGregor Drive City/PO: State: Zip Code: q MAKopac No YES 1. Does the proposed action only involve the legislative adoption of a plan, local law, ordinance, administrative rule, or regulation? No YES If Yes, attach a narrative description of the intent of the proposed action and the environmental resources that may be affected in the municipality and proceed to Part 2. If no, continue to question 2. No YES If Yes, list agency(s) name and permit or approval: Image: Control of the proposed action? 0.477 acres Image: Control of the proposed action? Image: Control of the acres 3. a. Total acreage of the site of the proposed action? 0.477 acres acres Image: Control of the applicant or project sponsor? Image: Control of the acres 4. Check all land uses that occur on, are adjoining or near the proposed action: Image: Control of the action of the proposed action? Image: Control of the acres Image: Control of the acres	See attached proposal. No tree cutting Fuel and storage of equipment will occur 100' off of	lake.		
Barry Marks E-Mail: <u>61bmarks@gmail.com</u> Address: 96 MacGregor Drive City/PO: State: Zip Code: q MAKopac NO YES 1. Does the proposed action only involve the legislative adoption of a plan, local law, ordinance, administrative rule, or regulation? NO YES If Yes, attach a narrative description of the intent of the proposed action and the environmental resources that may be affected in the municipality and proceed to Part 2. If no, continue to question 2. NO YES If Yes, list agency(s) name and permit or approval: Image: Control of the proposed action? 0.477 acres Image: Control of the acres 3. a. Total acreage of the site of the proposed action? 0.477 acres acres Image: Control of the applicant or project sponsor? acres 4. Check all land uses that occur on, are adjoining or near the proposed action: Image: Control of the acres Image: Control of the applicant or project sponsor? Image: Control of the acres				
Barry Marks E-Mail: <u>61bmarks@gmail.com</u> Address: 96 MacGregor Drive City/PO: State: Zip Code: q MAKopac NO YES 1. Does the proposed action only involve the legislative adoption of a plan, local law, ordinance, administrative rule, or regulation? NO YES If Yes, attach a narrative description of the intent of the proposed action and the environmental resources that may be affected in the municipality and proceed to Part 2. If no, continue to question 2. NO YES If Yes, list agency(s) name and permit or approval: Image: Control of the proposed action? 0.477 acres Image: Control of the acres 3. a. Total acreage of the site of the proposed action? 0.477 acres acres Image: Control of the applicant or project sponsor? acres 4. Check all land uses that occur on, are adjoining or near the proposed action: Image: Control of the acres Image: Control of the applicant or project sponsor? Image: Control of the acres		54		
Barry Marks E-Mail: <u>61bmarks@gmail.com</u> Address: 96 MacGregor Drive City/PO: State: Zip Code: q MAKopac NO YES 1. Does the proposed action only involve the legislative adoption of a plan, local law, ordinance, administrative rule, or regulation? NO YES If Yes, attach a narrative description of the intent of the proposed action and the environmental resources that may be affected in the municipality and proceed to Part 2. If no, continue to question 2. NO YES If Yes, list agency(s) name and permit or approval: Image: Control of the proposed action? 0.477 acres Image: Control of the acres 3. a. Total acreage of the site of the proposed action? 0.477 acres acres Image: Control of the applicant or project sponsor? acres 4. Check all land uses that occur on, are adjoining or near the proposed action: Image: Control of the acres Image: Control of the applicant or project sponsor? Image: Control of the acres				
Barry Marks E-Mail: <u>61bmarks@gmail.com</u> Address: 96 MacGregor Drive City/PO: State: Zip Code: q MAKopac NO YES 1. Does the proposed action only involve the legislative adoption of a plan, local law, ordinance, administrative rule, or regulation? NO YES If Yes, attach a narrative description of the intent of the proposed action and the environmental resources that may be affected in the municipality and proceed to Part 2. If no, continue to question 2. NO YES If Yes, list agency(s) name and permit or approval: Image: Control of the proposed action? 0.477 acres Image: Control of the acres 3. a. Total acreage of the site of the proposed action? 0.477 acres acres Image: Control of the applicant or project sponsor? acres 4. Check all land uses that occur on, are adjoining or near the proposed action: Image: Control of the acres Image: Control of the applicant or project sponsor? Image: Control of the acres				
Barry Marks E-Mail: <u>61bmarks@gmail.com</u> Address: 96 MacGregor Drive City/PO: State: Zip Code: q MAKopac No YES 1. Does the proposed action only involve the legislative adoption of a plan, local law, ordinance, administrative rule, or regulation? No YES If Yes, attach a narrative description of the intent of the proposed action and the environmental resources that may be affected in the municipality and proceed to Part 2. If no, continue to question 2. No YES If Yes, list agency(s) name and permit or approval: Image: Control of the proposed action? 0.477 acres Image: Control of the proposed action? Image: Control of the acres 3. a. Total acreage of the site of the proposed action? 0.477 acres acres Image: Control of the applicant or project sponsor? Image: Control of the acres 4. Check all land uses that occur on, are adjoining or near the proposed action: Image: Control of the action of the proposed action? Image: Control of the acres Image: Control of the acres				
Barry Marks E-Mail: 61bmarks@gmail.com Address: 96 MacGregor Drive City/PO: State: Zip Code: MARCPAC NY Io54/1 1. Does the proposed action only involve the legislative adoption of a plan, local law, ordinance, administrative rule, or regulation? NO YES If Yes, attach a narrative description of the intent of the proposed action and the environmental resources that may be affected in the municipality and proceed to Part 2. If no, continue to question 2. NO YES 2. Does the proposed action require a permit, approval or funding from any other government Agency? NO YES 3. a. Total acreage of the site of the proposed action? 0.477 acress acres . b. Total acreage to be physically disturbed? acres . . . c. Total acreage (project site and any contiguous properties) owned or controlled by the applicant or project sponsor? acres . . 4. Check all land uses that occur on, are adjoining or near the proposed action: 	Name of Applicant or Sponsor:	Telephone: out soo ooo	<u></u>	
Address: 96 MacGregor Drive City/PO: State: Zip Code: q MAK of ac NO YES I. Does the proposed action only involve the legislative adoption of a plan, local law, ordinance, administrative rule, or regulation? NO YES If Yes, attach a narrative description of the intent of the proposed action and the environmental resources that may be affected in the municipality and proceed to Part 2. If no, continue to question 2. NO YES 2. Does the proposed action require a permit, approval or funding from any other government Agency? NO YES If Yes, list agency(s) name and permit or approval: Image: Control of the site of the proposed action? 0.477 acres Image: Control of the acres 3. a. Total acreage to be physically disturbed? acres acres acres Image: Control of the applicant or project sponsor? acres 4. Check all land uses that occur on, are adjoining or near the proposed action: Image: Control of the proposed action? Image: Control of the proposed action? Image: Control of the proposed action?	Deve Maria			
96 MacGregor Drive State: Zip Code: City/PO: N Y I State: 97 MAKopac NV I State: 1. Does the proposed action only involve the legislative adoption of a plan, local law, ordinance, administrative rule, or regulation? NO YES If Yes, attach a narrative description of the intent of the proposed action and the environmental resources that may be affected in the municipality and proceed to Part 2. If no, continue to question 2. NO YES 2. Does the proposed action require a permit, approval or funding from any other government Agency? NO YES If Yes, list agency(s) name and permit or approval: Image: Control acreage of the site of the proposed action? 0.477 acres Image: Control acreage (project site and any contiguous properties) owned or controlled by the applicant or project sponsor? acres acres 4. Check all land uses that occur on, are adjoining or near the proposed action: Image: Control acreage (project site and any contiguous properties) Image: Control acreage (project site and any contiguous properties) Image: Control acreage (project site and any contiguous properties) Image: Control acreage (project site and any contiguous properties) Image: Control acreage (project site and any contiguous properties) Image: Control acreage (project site and any contiguous properties) Image: Control acreage (project site and any contiguous properties) Image: Control acreage (project site and any		E-Mail: 61bmarks@gmai	il.com	
City/PO: State: Zip Code: q MAhopac NY IosYI 1. Does the proposed action only involve the legislative adoption of a plan, local law, ordinance, administrative rule, or regulation? NO YES If Yes, attach a narrative description of the intent of the proposed action and the environmental resources that may be affected in the municipality and proceed to Part 2. If no, continue to question 2. NO YES 2. Does the proposed action require a permit, approval or funding from any other government Agency? NO YES If Yes, list agency(s) name and permit or approval: 0.477 acres Image: Control acreage of the site of the proposed action? 0.477 acres 3. a. Total acreage of the site of the proposed action? acres acres acres 4. Check all land uses that occur on, are adjoining or near the proposed action: acres acres acres				
q MAkopac NY 10341 1. Does the proposed action only involve the legislative adoption of a plan, local law, ordinance, administrative rule, or regulation? NO YES If Yes, attach a narrative description of the intent of the proposed action and the environmental resources that may be affected in the municipality and proceed to Part 2. If no, continue to question 2. NO YES 2. Does the proposed action require a permit, approval or funding from any other government Agency? NO YES If Yes, list agency(s) name and permit or approval: Improve the proposed action? 0.477 acres Improve the proposed action? 3. a. Total acreage of the site of the proposed action? 0.477 acres acres Improve the proposed action? c. Total acreage (project site and any contiguous properties) owned or controlled by the applicant or project sponsor? acres acres 4. Check all land uses that occur on, are adjoining or near the proposed action: 4. Check all land uses that occur on, are adjoining or near the proposed action:				
1. Does the proposed action only involve the legislative adoption of a plan, local law, ordinance, administrative rule, or regulation? NO YES If Yes, attach a narrative description of the intent of the proposed action and the environmental resources that may be affected in the municipality and proceed to Part 2. If no, continue to question 2. NO YES 2. Does the proposed action require a permit, approval or funding from any other government Agency? NO YES If Yes, list agency(s) name and permit or approval: 0.477 acres Image: Construction of the proposed action? Image: Construction of the prop				
administrative rule, or regulation? It of the intent of the proposed action and the environmental resources that may be affected in the municipality and proceed to Part 2. If no, continue to question 2. Image: Content of the intent of the proposed action and the environmental resources that may be affected in the municipality and proceed to Part 2. If no, continue to question 2. 2. Does the proposed action require a permit, approval or funding from any other government Agency? NO YES If Yes, list agency(s) name and permit or approval: Image: Content of the proposed action? NO YES 3. a. Total acreage of the site of the proposed action? 0.477 acres Image: Content of the applicant or project sponsor? Image: Content of the applicant or project sponsor? Image: Content of the proposed action and the environmental resources that iteration acres 4. Check all land uses that occur on, are adjoining or near the proposed action: Image: Content of the proposed action and the environmental resources action: Image: Content of the proposed action and the environment of the proposed action:	1. Does the proposed action only involve the legislative adoption of a plan loca			MERC
may be affected in the municipality and proceed to Part 2. If no, continue to question 2. Image: Control in the municipality and proceed to Part 2. If no, continue to question 2. 2. Does the proposed action require a permit, approval or funding from any other government Agency? NO YES If Yes, list agency(s) name and permit or approval: Image: Control in the proposed action? 0.477 acres Image: Control in the proposed action? Image: Con	administrative rule, or regulation?			YES
2. Does the proposed action require a permit, approval or funding from any other government Agency? NO YES If Yes, list agency(s) name and permit or approval: 0.477 acres Image: Control of the proposed action? Image: Control of the	If Yes, attach a narrative description of the intent of the proposed action and the e	nvironmental resources th	at 🔽	
If Yes, list agency(s) name and permit or approval: Image: Constraint of the proposed action? Image: Con				
 a. Total acreage of the site of the proposed action? b. Total acreage to be physically disturbed? c. Total acreage (project site and any contiguous properties) owned or controlled by the applicant or project sponsor? acres 4. Check all land uses that occur on, are adjoining or near the proposed action:	If Yes, list agency(s) name and permit or approval or funding from any one	a government Agency?		YES
 b. Total acreage to be physically disturbed? c. Total acreage (project site and any contiguous properties) owned or controlled by the applicant or project sponsor? acres 4. Check all land uses that occur on, are adjoining or near the proposed action: 				
 c. Total acreage (project site and any contiguous properties) owned or controlled by the applicant or project sponsor?acres 4. Check all land uses that occur on, are adjoining or near the proposed action: 				
4. Check all land uses that occur on, are adjoining or near the proposed action:	c. Total acreage (project site and any contiguous properties) owned	acres		
	or controlled by the applicant or project sponsor?	acres		3
	A Check all land uses that occur on an adjoining on poor the proposed exting			
3. Commercial Y Residential (suburban)			1)	
		10	ban)	
Forest Agriculture Aquatic Other(Specify):		cify):		
Parkland	Parkland			8

			-
5. Is the proposed action,	NO	YES	N/A
a. A permitted use under the zoning regulations?		\checkmark	
b. Consistent with the adopted comprehensive plan?		\checkmark	
6 Is the proposed action consistent with the production of the evicting built or extend the decay		NO	YES
6. Is the proposed action consistent with the predominant character of the existing built or natural landscape?			$\overline{\mathbf{V}}$
7. Is the site of the proposed action located in, or does it adjoin, a state listed Critical Environmental Area?		NO	YES
If Yes, identify:			TES
		\checkmark	
8. a. Will the proposed action result in a substantial increase in traffic above present levels?		NO	YES
b. Are public transportation services available at or near the site of the proposed action?		\checkmark	
		\checkmark	
c. Are any pedestrian accommodations or bicycle routes available on or near the site of the proposed action?		\checkmark	
9. Does the proposed action meet or exceed the state energy code requirements?		NO	YES
If the proposed action will exceed requirements, describe design features and technologies:			
		\checkmark	
10. Will the proposed action connect to an existing public/private water supply?		NO	YES
If No, describe method for providing potable water:			
		\checkmark	
11. Will the proposed action connect to existing wastewater utilities?			
	-	NO	YES
If No, describe method for providing wastewater treatment:		\checkmark	
12. a. Does the project site contain, or is it substantially contiguous to, a building, archaeological site, or distric	t	NO	YES
which is listed on the National or State Register of Historic Places, or that has been determined by the Commissioner of the NYS Office of Parks, Recreation and Historic Preservation to be eligible for listing on the	[\checkmark	
State Register of Historic Places?			
			$\overline{\mathbf{A}}$
b. Is the project site, or any portion of it, located in or adjacent to an area designated as sensitive for archaeological sites on the NY State Historic Preservation Office (SHPO) archaeological site inventory?			ليتيتها
13. a. Does any portion of the site of the proposed action, or lands adjoining the proposed action, contain wetlands or other waterbodies regulated by a federal, state or local agency?		NO	YES
			\checkmark
b. Would the proposed action physically alter, or encroach into, any existing wetland or waterbody?		\checkmark	
If Yes, identify the wetland or waterbody and extent of alterations in square feet or acres:	[
		A REAL PROPERTY.	

14. Identify the typical habitat types that occur on, or are likely to be found on the project site. Check all that apply:	-	
Shoreline Forest Agricultural/grasslands Early mid-successional		
Wetland Urban Suburban		
15. Does the site of the proposed action contain any species of animal, or associated habitats, listed by the State or	NO	YES
Federal government as threatened or endangered?		
16. Is the project site located in the 100-year flood plan?	NO	YES
	\square	
17. Will the proposed action create storm water discharge, either from point or non-point sources?	NO	YES
If Yes,	D	
a. Will storm water discharges flow to adjacent properties?	Ø	
b. Will storm water discharges be directed to established conveyance systems (runoff and storm drains)?	\square	
If Yes, briefly describe:		
18. Does the proposed action include construction or other activities that would result in the impoundment of water	NO	YES
or other liquids (e.g., retention pond, waste lagoon, dam)?		
If Yes, explain the purpose and size of the impoundment:	N	\square
49. Has the site of the proposed action or an adjoining property been the location of an active or closed solid waste	NO	YES
management facility?		
If Yes, describe:		
20.Has the site of the proposed action or an adjoining property been the subject of remediation (ongoing or	NO	YES
completed) for hazardous waste? If Yes, describe:		
	M	
I CERTIFY THAT THE INFORMATION PROVIDED ABOVE IS TRUE AND ACCURATE TO THE BE MY KNOWLEDGE	ST OF	
Applicant/sponsor/name: Barry Marks Date: 83	23	
Signature: Title: Home owner		

EAF Mapper Summary Report



Area]	No
Part 1 / Question 12a [National or State Register of Historic Places or State Eligible Sites]	No
Part 1 / Question 12b [Archeological Sites]	Yes
Part 1 / Question 13a [Wetlands or Other Regulated Waterbodies]	Yes - Digital mapping information on local and federal wetlands and waterbodies is known to be incomplete. Refer to EAF Workbook.
Part 1 / Question 15 [Threatened or Endangered Animal]	No
Part 1 / Question 16 [100 Year Flood Plain]	No
Part 1 / Question 20 [Remediation Site]	No



57 Route 6 Suite 208 Baldwin Place, New York 10505 (914) 479-2537/Fax: (914) 293-0094 www.landworkcontractors.com

