ROBERT LAGA Chairman

NICHOLAS FANNIN Vice Chairman

RICHARD FRANZETTI, P.E. *Wetland Inspector* 

ROSE TROMBETTA Secretary

# TOWN OF CARMEL ENVIRONMENTAL CONSERVATION BOARD



60 McAlpin Avenue Mahopac, New York 10541 Tel. (845) 628-1500 - Ext. 190 www.ci.carmel.ny.us

#### **BOARD MEMBERS**

Edward Barnett Anthony Federice Nicole Sedran

# **ENVIRONMENTAL CONSERVATION BOARD AGENDA**

# **DECEMBER 15, 2022 - 7:30 P.M.**

#### **ELIGIBLE FOR A PERMIT**

APPLICANT	ADDRESS	TAX MAP #	<b>COMMENTS</b>
1. Boehm, Austin	672 Union Valley Road	76.20-1-8	Renovate Existing House On Same Footprint

#### SUBMISSION OF AN APPLICATION OR LETTER OF PERMISSION

2. King, Roy

29 Tyler Court

64.11-1-77

Install Floating Dock

#### MISCELLANEOUS

3. Minutes - 11/03/22

Robert Laga, Chairman of Environmental Conservation

Town of Carmel

60 McAlpin Ave

Mahopac NY 10541

Re: Construction sequence for 29 Tyler Court

Tax map # 64.11-77

The following is the project plan for installation of a floating dock:

\* Frame on land outside the buffer

\* Carry dock to the lake & install

\* All work to be done with hand, no heavy equipment needed no disturbance of land required.

Sincerely,

**Roy King** 

**ROBERT LAGA** TOWN OF CARMEL **BOARD MEMBERS** Chairman ENVIRONMENTAL CONSERVATION BOARD **Edward Barnett** NICHOLAS FANNIN **Anthony Federice** Vice Chairman **Nicole Sedran RICHARD FRANZETTI** Wetland Inspector **60 McAlpin Avenue** Mahopac, New York 10541 **ROSE TROMBETTA** Tel. (845) 628-1500 - Ext. 190 Secretary www.ci.carmel.ny.us APPLICATION FOR WETLAND PERMIT OR LETTER OF PERMISSION Name of Applicant: **Address of Applicant** Email: <sup>1</sup> ame and Address of Owner if different from Applicant: **Telephone**# 64.11-1 **Property Address** if Annli--Agency Submitting Applic le Location of Wetland: Size of Work Section & Specific Location: Will Project Utilize State Owned Lands? If Yes, Specify: Type and extent of work (feet of new channel, yards of material to be removed, draining, dredging, filling, etc). A brief description of the regulated activity (attach supporting details **Anticipated Completion Date: Proposed Start Date:** Fee Paid \$

**CERTIFICATION** 

I hereby affirm under penalty of perjury that information provided on this form is true to the best of my knowledge and belief, false statements made herein are punishable as a Class A misdemeanor pursuant to Section 210.45 of the Penal Law. As a condition to the issuance of a permit, the applicant accepts full legal responsibility for all damage, direct or indirect, or whatever nature, and by whomever suffered, arising out of the project described here-in and agrees to indemnify and save harmless the Town of Carmel from suits, actions, damages and costs of every name and description resulting from the said project.

SIGNATURE

12/12/22

# Short Environmental Assessment Form Part 1 - Project Information

#### **Instructions for Completing**

**Part 1 – Project Information.** The applicant or project sponsor is responsible for the completion of Part 1. Responses become part of the application for approval or funding, are subject to public review, and may be subject to further verification. Complete Part 1 based on information currently available. If additional research or investigation would be needed to fully respond to any item, please answer as thoroughly as possible based on current information.

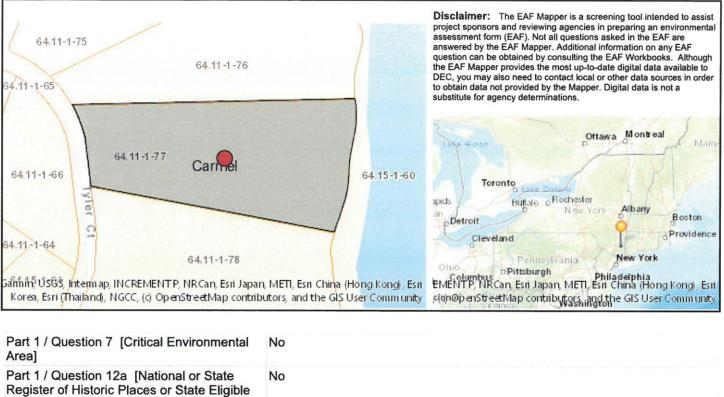
Complete all items in Part 1. You may also provide any additional information which you believe will be needed by or useful to the lead agency; attach additional pages as necessary to supplement any item.

Part 1 – Project and Sponsor Information				
Name of Action or Project:				
Floating Dock				
Project Location (describe, and attach a location map):				
29 Tyler Court, Mahopac, NY 10541				
Brief Description of Proposed Action:				
Install a 8' x 20' floating dock.				
Name of Applicant or Sponsor:	Telephone: ?			
Roy King	E-Mail:	7		
Address:				
29 Tyler Court				
City/PO: Mahopac	State: New York	Zip Code: 10541		
1. Does the proposed action only involve the legislative adoption of a plan, local law, ordinance, administrative rule, or regulation?       NO       YE				
If Yes, attach a narrative description of the intent of the proposed action and the environmental resources that may be affected in the municipality and proceed to Part 2. If no, continue to question 2.				
2. Does the proposed action require a permit, approval or funding from any other government Agency? NO YES				
If Yes, list agency(s) name and permit or approval:				
3. a. Total acreage of the site of the proposed action?	acres	I		
<ul> <li>b. Total acreage to be physically disturbed?</li> <li>c. Total acreage (project site and any contiguous properties) owned</li> </ul>	0 acres			
or controlled by the applicant or project sponsor?	acres			
4. Check all land uses that occur on, are adjoining or near the proposed action:				
5. 🗌 Urban 🗌 Rural (non-agriculture) 🔲 Industrial 🔲 Commercial 🗹 Residential (suburban)				
Forest Agriculture Aquatic Other(Spec	cify):			
Parkland				

5. Is the proposed action,	NO	YES	N/A
a. A permitted use under the zoning regulations?		~	
b. Consistent with the adopted comprehensive plan?		~	
6. Is the proposed action consistent with the predominant character of the existing built or natural landscape?		NO	YES
o. Is the proposed action consistent with the predominant endracter of the existing built of natural fandscape:			~
7. Is the site of the proposed action located in, or does it adjoin, a state listed Critical Environmental Area?		NO	YES
If Yes, identify:		V	
		NO	YES
8. a. Will the proposed action result in a substantial increase in traffic above present levels?			
b. Are public transportation services available at or near the site of the proposed action?			
c. Are any pedestrian accommodations or bicycle routes available on or near the site of the proposed			
9. Does the proposed action meet or exceed the state energy code requirements?		NO	YES
If the proposed action will exceed requirements, describe design features and technologies:			
		V	
· .	s		
10. Will the proposed action connect to an existing public/private water supply?		NO	YES
If No, describe method for providing potable water:			
N/A		V	
11. Will the proposed action connect to existing wastewater utilities?		NO	YES
If No, describe method for providing wastewater treatment:		110	115
If No, describe method for providing wastewater treatment.			
12. a. Does the project site contain, or is it substantially contiguous to, a building, archaeological site, or distric which is listed on the National or State Register of Historic Places, or that has been determined by the	t	NO	YES
Commissioner of the NYS Office of Parks, Recreation and Historic Preservation to be eligible for listing on the		~	
State Register of Historic Places?			
b. Is the project site, or any portion of it, located in or adjacent to an area designated as sensitive for archaeological sites on the NY State Historic Preservation Office (SHPO) archaeological site inventory?			1
13. a. Does any portion of the site of the proposed action, or lands adjoining the proposed action, contain		NO	YES
wetlands or other waterbodies regulated by a federal, state or local agency?			~
b. Would the proposed action physically alter, or encroach into, any existing wetland or waterbody?			
If Yes, identify the wetland or waterbody and extent of alterations in square feet or acres:			

14. Identify the typical habitat types that occur on, or are likely to be found on the project site. Check all that apply:			
Shoreline Forest Agricultural/grasslands Early mid-successional			
🗹 Wetland 🔲 Urban 🗌 Suburban			
15. Does the site of the proposed action contain any species of animal, or associated habitats, listed by the State or			
Federal government as threatened or endangered?			
16. Is the project site located in the 100-year flood plan?	NO	YES	
17. Will the proposed action create storm water discharge, either from point or non-point sources?	NO	YES	
If Yes,	~		
a. Will storm water discharges flow to adjacent properties?	~		
b. Will storm water discharges be directed to established conveyance systems (runoff and storm drains)? If Yes, briefly describe:	V		
	NO	VDQ	
18. Does the proposed action include construction or other activities that would result in the impoundment of water or other liquids (e.g., retention pond, waste lagoon, dam)?	NO	YES	
If Yes, explain the purpose and size of the impoundment:			
	~		
19. Has the site of the proposed action or an adjoining property been the location of an active or closed solid waste	NO	YES	
management facility? If Yes, describe:			
	V		
20.Has the site of the proposed action or an adjoining property been the subject of remediation (ongoing or completed) for hazardous waste?	NO	YES	
If Yes, describe:			
	~		
I CERTIFY THAT THE INFORMATION PROVIDED ABOVE IS TRUE AND ACCURATE TO THE BEST OF			
MY KNOWLEDGE			
Applicant/sponsor/name: 1704 16126- Date: 12/1	121	122	
Applicant/sponsor/name: <u>Roy Kind</u> <u>Date: 12/1</u> Signature: <u>Title: Dwwerk</u>			

# EAF Mapper Summary Report



Register of Historic Places or State Eligible Sites]	
Part 1 / Question 12b [Archeological Sites]	Yes
Part 1 / Question 13a [Wetlands or Other Regulated Waterbodies]	Yes - Digital mapping information on local and federal wetlands and waterbodies is known to be incomplete. Refer to EAF Workbook.
Part 1 / Question 15 [Threatened or Endangered Animal]	No
Part 1 / Question 16 [100 Year Flood Plain]	Yes
Part 1 / Question 20 [Remediation Site]	No

# **TOWN OF CARMEL HIGHWAY DEPARTMENT**

Carmel Highway Department 55 McAlpin Avenue Mahopac, NY 10541

MICHAEL SIMONE Superintendent of Highways

845.628.7474 FAX 845.628.1471 MSimone@bestweb.net

June 22, 2022

Roy King 29 Tyler Court Mahopac, NY 10541

Re: 29 Tyler Court Tax Map Lot #64.11-1-77 Owner: Roy King

This letter is being issued to inform anyone that Mr. Roy King, owner of the above reference property, has Highway Department permission to maintain the drainage easement and retention pond located on his property.

This work may include the clearing of debris, vegetation and trees from pipe, basins, slopes and pond in any and all parts of the Town's Drainage Easement, situated on his property.

Town of Carmel Highway Dept.

F2-20

Michael Simone Highway Superintendent

NOTE: This is an update to the notice issued September 15, 2021

Carmel Highway Department 55 MCAlpin Avenue Mahopac, N.Y. 10541

(845) 628-7474

MICHAEL SIMONE Superintendent of Highways

September 15, 2021

Re: Tax Map Lot #64.11-1-77 Owner: Roy King

This letter is being issued to inform anyone that Mr. Roy King, owner of T.M. Lot #64.11-1-77, has Highway Department permission to maintain the drainage easement right of way and retention pond on his property.

This work consists of clearing vegetation in the right of way and clearing pond slopes and basin of unwanted trees growing in and around the pond and right of way.

Town of Carmel Highway Dept.

Michael Simone Highway Superintendent



### NEW YORK STATE DEPARTMENT OF ENVIRONMENTAL CONSERVATION

Division of Environmental Permits, Region 3 21 South Putt Corners Road, New Paltz, NY 12561-1620 P: (845) 256-3054 | F: (845) 255-4659 www.dec.ny.gov



## Department of Environmental Conservation

## IMPORTANT NOTICE TO ALL PERMITTEES

The permit you requested is enclosed. Please read it carefully and note the conditions that are included in it. The permit is valid for only that activity expressly authorized therein; work beyond the scope of the permit may be considered a violation of law and be subject to appropriate enforcement action. Granting of this permit does not relieve the permittee of the responsibility of obtaining any other permission, consent or approval from any other federal, state, or local government which may be required.

Please note the expiration date of the permit. Applications for permit renewal should be made well in advance of the expiration date (minimum of 30 days) and submitted to the Regional Permit Administrator at the above address. For SPDES, Solid Waste and Hazardous Waste Permits, renewals must be made at least 180 days prior to the expiration date.

The DEC permit number & program ID number noted on page 1 under "Permit Authorization" of the permit are important and should be retained for your records. These numbers should be referenced on all correspondence related to the permit, and on any future applications for permits associated with this facility/project area.

If a permit notice sign is enclosed, you must post it at the work site with appropriate weather protection, as well as a copy of the permit per General Condition 1.

If you have any questions on the extent of work authorized or your obligations under the permit, please contact the staff person indicated below or the Division of Environmental Permits at the above address.

Frank Benedetto

Frank Benedetto

Division of Environmental Permits, Region 3 Telephone (845) 256-0208 Frank.benedetto@dec.ny.gov





# **PERMIT** Under the Environmental Conservation Law (ECL)

Permittee and Facility Information

Permit Issued To: Roy King 29 Tyler Ct Mahopac, NY 10541 (914) 490-4494

**Facility:** King Property 29 Tyler Ct Mahopac, NY 10541

Facility Location: in CARMEL in PUTNAM COUNTYFacility Principal Reference Point: NYTM-E: 604.1864232140241NYTM-N:4582.878866329171NYTM-N:

Latitude: 41°23'26.5" Longitude: 73°45'13.7"

**Authorized Activity:** This permit authorizes disturbance to NYS Freshwater Wetland OL-18 (Class I) associated with the construction of a 8' by 20' floating dock.

# **Permit Authorizations**

### Freshwater Wetlands - Under Article 24

Permit ID 3-3720-00476/00001 New Permit

Effective Date: <u>11/17/2022</u>

Expiration Date: 12/31/2027

# **NYSDEC** Approval

By acceptance of this permit, the permittee agrees that the permit is contingent upon strict compliance with the ECL, all applicable regulations, and all conditions included as part of this permit.

Permit Administrator: CHRISTOPHER LANG, Deputy Regional Permit Administrator Address: NYSDEC Region 3 Headquarters

21 S Putt Corners Rd New Paltz, NY 12561 Chris Lang

Authorized Signature:

Digitally signed by Chris Lang Date 2022.11/.17 11:36:26 -05'00'

## **Distribution List**

Sarah Pawliczak; NYSDEC Brian Orzel; USACE Town of Carmel Maria Tupper-Goebel; NYCDEP

# **Permit Components**

### NATURAL RESOURCE PERMIT CONDITIONS

### GENERAL CONDITIONS, APPLY TO ALL AUTHORIZED PERMITS

### NOTIFICATION OF OTHER PERMITTEE OBLIGATIONS

# **Permit Attachments**

Permit Sign

# NATURAL RESOURCE PERMIT CONDITIONS - Apply to the Following Permits: FRESHWATER WETLANDS

**1. Conformance With Plans** All activities authorized by this permit must be in strict conformance with the approved plans submitted by the applicant or applicant's agent as part of the permit application. Such approved plans were prepared by the applicant and consist of untitled plans, received by DEC on October 21, 2022.

2. **Post Permit Sign** The permit sign enclosed with this permit shall be posted in a conspicuous location on the worksite and adequately protected from the weather.

**3. Notice of Intent to Commence Work** The permittee or their representative must notify Sarah Pawliczak of the DEC Bureau of Ecosystem Health via email (sarah.pawliczak@dec.ny.gov) no less than 48

hours prior to the commencement of work.

4. Prior Approval of Changes If the permittee desires to make any minor changes to the scope of work shown in the approved plans referenced in Natural Resource Permit Condition 1, the permittee shall submit a request via email to Sarah Pawliczak of the DEC Bureau of Ecosystem Health(sarah.pawliczak@dec.ny.gov) to make such proposed changes. The proposed changes shall not be implemented unless authorized in writing by the Department. Issuance of such approval without modification of the permit is at the Department's discretion.

5. No Equipment in Wetland Heavy equipment, including bulldozers, backhoes, payloaders, etc., shall not be operated in the wetland.

6. Use Pressure Treated Wood Where treated wood lumber is to be used in the construction of inwater structures, only pressure treated wood with a preservative and treatment process approved (stamped or otherwise marked as certified) by the American Wood Preservative Association can be used. Wood treated with CCA (Chromated Copper Arsenate) or ACQ (Alkaline Copper Quat) can be used in all aquatic environments. Wood treated with Pentachlorophenol can only be used in freshwater applications. 7. Invasive Species (Non-native Vegetation) To prevent the unintentional introduction or spread of invasive species, the permittee must ensure that all construction equipment be cleaned of mud, seeds, vegetation and other debris before entering any approved construction areas within the state regulated freshwater wetland or its 100 foot adjacent area.

8. State Not Liable for Damage The State of New York shall in no case be liable for any damage or injury to the structure or work herein authorized which may be caused by or result from future operations undertaken by the State for the conservation or improvement of navigation, or for other purposes, and no claim or right to compensation shall accrue from any such damage.

9. State May Order Removal or Alteration of Work If future operations by the State of New York require an alteration in the position of the structure or work herein authorized, or if, in the opinion of the Department of Environmental Conservation it shall cause unreasonable obstruction to the free navigation of said waters or flood flows or endanger the health, safety or welfare of the people of the State, or cause loss or destruction of the natural resources of the State, the owner may be ordered by the Department to remove or alter the structural work, obstructions, or hazards caused thereby without expense to the State, and if, upon the expiration or revocation of this permit, the structure, fill, excavation, or other modification of the watercourse hereby authorized shall not be completed, the owners, shall, without expense to the State, and to such extent and in such time and manner as the Department of Environmental Conservation may require, remove all or any portion of the watercourse. No claim shall be made against the State of New York on account of any such removal or alteration.

10. State May Require Site Restoration If upon the expiration or revocation of this permit, the project hereby authorized has not been completed, the applicant shall, without expense to the State, and to such extent and in such time and manner as the Department of Environmental Conservation may lawfully require, remove all or any portion of the uncompleted structure or fill and restore the site to its former condition. No claim shall be made against the State of New York on account of any such removal or alteration.

11. Precautions Against Contamination of Waters All necessary precautions shall be taken to preclude contamination of any wetland or waterway by suspended solids, sediments, fuels, solvents, lubricants, epoxy coatings, paints, concrete, leachate or any other environmentally deleterious materials associated with the project.

# **GENERAL CONDITIONS - Apply to ALL Authorized Permits:**

1. Facility Inspection by The Department The permitted site or facility, including relevant records, is subject to inspection at reasonable hours and intervals by an authorized representative of the Department of Environmental Conservation (the Department) to determine whether the permittee is complying with this permit and the ECL. Such representative may order the work suspended pursuant to ECL 71- 0301 and SAPA 401(3).

The permittee shall provide a person to accompany the Department's representative during an inspection to the permit area when requested by the Department.

#### NEW YORK STATE DEPARTMENT OF ENVIRONMENTAL CONSERVATION Facility DEC ID 3-3720-00476



A copy of this permit, including all referenced maps, drawings and special conditions, must be available for inspection by the Department at all times at the project site or facility. Failure to produce a copy of the permit upon request by a Department representative is a violation of this permit.

2. Relationship of this Permit to Other Department Orders and Determinations Unless expressly provided for by the Department, issuance of this permit does not modify, supersede or rescind any order or determination previously issued by the Department or any of the terms, conditions or requirements contained in such order or determination.

3. Applications For Permit Renewals, Modifications or Transfers The permittee must submit a separate written application to the Department for permit renewal, modification or transfer of this permit. Such application must include any forms or supplemental information the Department requires. Any renewal, modification or transfer granted by the Department must be in writing. Submission of applications for permit renewal, modification or transfer are to be submitted to:

Regional Permit Administrator NYSDEC Region 3 Headquarters 21 S Putt Corners Rd New Paltz, NY12561

**4. Submission of Renewal Application** The permittee must submit a renewal application at least 30 days before permit expiration for the following permit authorizations: Freshwater Wetlands.

**5. Permit Modifications, Suspensions and Revocations by the Department** The Department reserves the right to exercise all available authority to modify, suspend or revoke this permit. The grounds for modification, suspension or revocation include:

- a. materially false or inaccurate statements in the permit application or supporting papers;
- b. failure by the permittee to comply with any terms or conditions of the permit;
- c. exceeding the scope of the project as described in the permit application;
- d. newly discovered material information or a material change in environmental conditions, relevant technology or applicable law or regulations since the issuance of the existing permit;
- e. noncompliance with previously issued permit conditions, orders of the commissioner, any provisions of the Environmental Conservation Law or regulations of the Department related to the permitted activity.

**6. Permit Transfer** Permits are transferrable unless specifically prohibited by statute, regulation or another permit condition. Applications for permit transfer should be submitted prior to actual transfer of ownership.

# NOTIFICATION OF OTHER PERMITTEE OBLIGATIONS

### Item A: Permittee Accepts Legal Responsibility and Agrees to Indemnification

The permittee, excepting state or federal agencies, expressly agrees to indemnify and hold harmless the Department of Environmental Conservation of the State of New York, its representatives, employees, and agents ("DEC") for all claims, suits, actions, and damages, to the extent attributable to the permittee's acts or omissions in connection with the permittee's undertaking of activities in connection with, or operation and maintenance of, the facility or facilities authorized by the permit whether in compliance or not in compliance with the terms and conditions of the permit. This indemnification does not extend to any claims, suits, actions, or damages to the extent attributable to DEC's own negligent or intentional acts or omissions, or to any claims, suits, or actions naming the DEC and arising under Article 78 of the New York Civil Practice Laws and Rules or any citizen suit or civil rights provision under federal or state laws.

### Item B: Permittee's Contractors to Comply with Permit

The permittee is responsible for informing its independent contractors, employees, agents and assigns of their responsibility to comply with this permit, including all special conditions while acting as the permittee's agent with respect to the permitted activities, and such persons shall be subject to the same sanctions for violations of the Environmental Conservation Law as those prescribed for the permittee.

### Item C: Permittee Responsible for Obtaining Other Required Permits

The permittee is responsible for obtaining any other permits, approvals, lands, easements and rights-ofway that may be required to carry out the activities that are authorized by this permit.

### Item D: No Right to Trespass or Interfere with Riparian Rights

This permit does not convey to the permittee any right to trespass upon the lands or interfere with the riparian rights of others in order to perform the permitted work nor does it authorize the impairment of any rights, title, or interest in real or personal property held or vested in a person not a party to the permit.

# Re: Kirk Lake - Tyler Ct.

From: Roy King (roysking007@yahoo.com)

To: dalderisio@dep.nyc.gov

Date: Thursday, August 11, 2022 at 09:23 AM EDT

Thank you

Sent from Yahoo Mail on Android

On Thu, Aug 11, 2022 at 8:38 AM, Alderisio, David <DAlderisio@dep.nyc.gov> wrote:

Mr. King: As per our phone conversation, DEP does not require an application/permit to be submitted, for your boat dock on Kirk Lake. Please contact me if you have any questions.

David Alderisio | Associate Project Manager I | NYC Environmental Protection Bureau of Water Supply | EOH Regulatory & Engineering Programs (O) 914 749 5451 | dalderisio@dep.nyc.gov

#### Joint Application Form, I-6143, Project Roy King

#### From: Lewis, Saundra (OGS) (saundra.lewis@ogs.ny.gov)

To: roysking007@yahoo.com; dep.r3@dec.ny.gov; cenan.publicnotice@usace.army.mil; doscstlcr@dos.ny.gov

Cc. elena.holtzclaw@ogs.ny.gov

Date: Monday, November 7, 2022 at 01:59 PM EST

Good morning/afternoon,

The New York State Office of General Services (NYSOGS) has received the Joint Application Form (JAF) for your proposed project for floating dock and assigned it project

Based on a review of the proposed activities, it has been determined that the activities do not require a permit from the NYSOGS. Please save this email as proof of det

#### Not State Owned.

#### Please be aware that this determination does not obviate the need for permits and/or permissions from other involved agencies.

Thank you for your interest in the Lands Underwater Program which is administered by the Office of General Services. Should you have any questions, please do not he

#### Best,

Sandy Lewis Office Assistant 1

Office of General Services | Divison of Real Estate | State Asset & Land Management 40<sup>th</sup> Floor, Corning Tower, ESP, Albany, NY 12242 p. (518) 474-2195 | <u>saundra.lewis@ogs.ny.gov</u> <u>www.ogs.ny.gov</u>

#### JAF to log in

Ralph W. Hill, PLS Real Estate Officer 1

Office of General Services | Division of Real Estate | State Asset and Land Management 40<sup>th</sup> Floor, Corning Tower, ESP, Albany, NY 12242 p. (518) 474-2195 | c. (518)-937-8497 | ralph.hill@ogs.ny.gov www.ogs.ny.gov


From: donna kin <dnonny@yahoo.com> Sent: Wednesday, November 2, 2022 10:36 AM To: OGS.sm.Land.Management <OGS.sm.Land.Management@ogs.ny.gov> Subject: Document - Nov 2, 2022, 10:23 AM

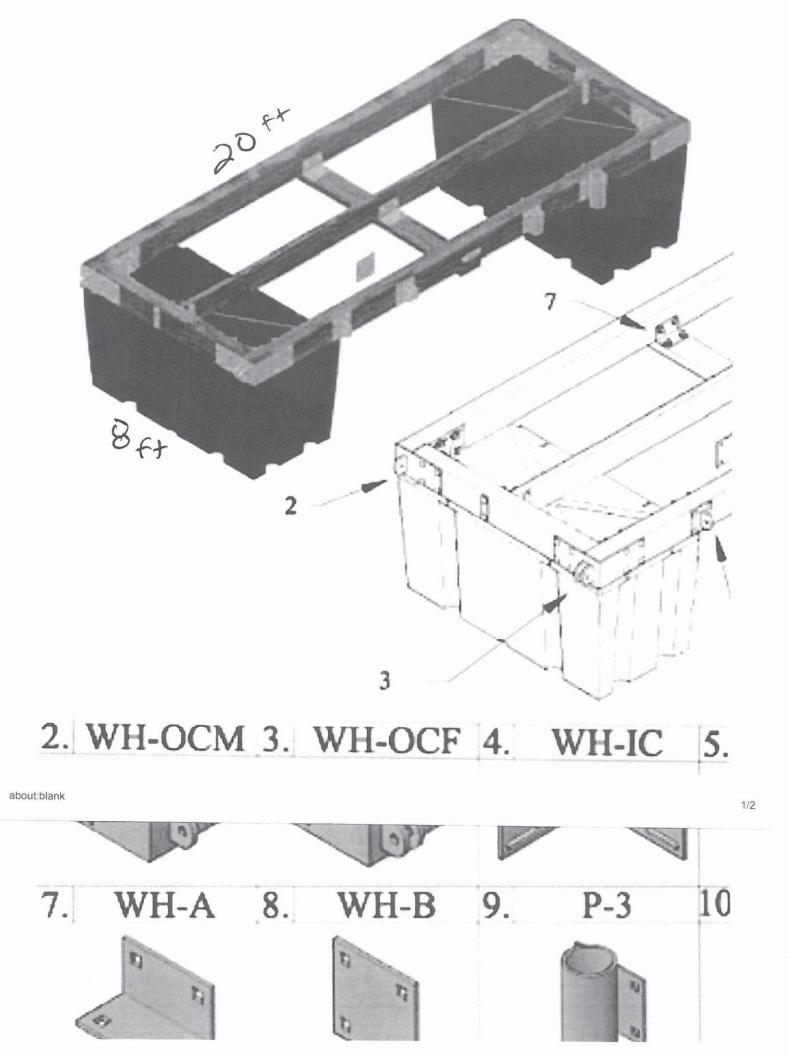
You don't often get email from dnonny@yahoo.com. Learn why this is important

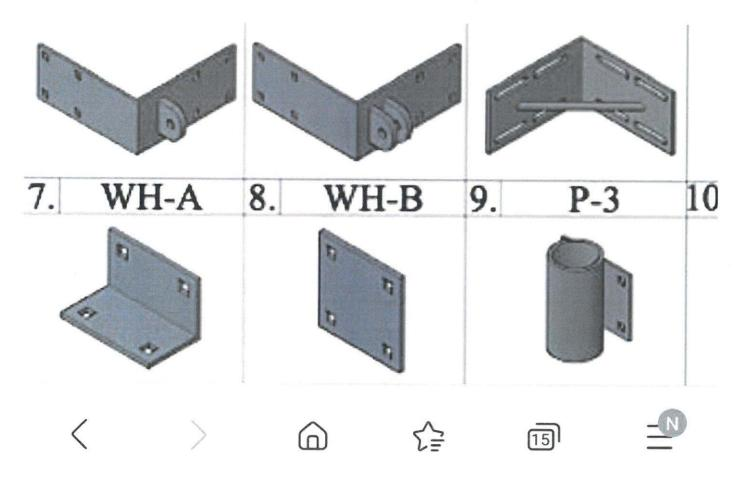
Hi Sandy,

Attached is the joint application form, pictures of what the floating dock looks like which is 8×20 as stated on the form, letter from DEP, pictures of the flat grassy area where the dock Please let me know if you need anything else. Thank you.

Roy & Donna King 914-490-4494 845-494-2836







Sent from Yahoo Mail on Android

Tyler Court House #29 Concrete Walls 12' 24ice 8

